DMATS

TRANSPORTATION IMPROVEMENT PROGRAM



FOR THE
DUBUQUE, IOWA, ILLINOIS and WISCONSIN
URBANIZED AREA

FFY 2022 - 2025



FFY 2022 - 2025

TRANSPORTATION IMPROVEMENT PROGRAM

FOR THE DUBUQUE, IOWA, ILLINOIS and WISCONSIN URBANIZED AREA

PREPARED BY EAST CENTRAL INTERGOVERNMENTAL ASSOCIATION

On behalf of the

Dubuque Metropolitan Area Transportation Study

Final Amended January 13, 2022

DISCLAIMER #1

The preparation of this document was financed in part through federal funds provided by the U.S. Department of Transportation, Federal Highway Administration, and Federal Transit Administration.

DISCLAIMER #2

The projects listed in the state portion of this TIP represent the Illinois Department of Transportation's best estimate concerning project scheduling in Fiscal Years contained in this TIP. Although the department intends to proceed with the projects listed, unforeseen events can impact the schedule for individual projects. Among these are funding availability (federal, state, local), project readiness (environmental problems, engineering, land acquisition), and the department's need to retain programmatic flexibility to address changing conditions and priorities on the state highway system.

CAVEAT

The contents of this document reflect information given to ECIA by the various implementing agencies named within. This document does not constitute a standard, specification, or regulation.

This Page Intentionally Left Blank

Table of Contents

INTRODUCTION	4
PROJECT SELECTION CRITERIA	4
A DETAIL PROJECT SCORING CRITERIA IS PROVIDED IN APPENDIX A	5
FAST ACT FIXING AMERICA'S SURFACE TRANSPORTATION ACT	9
ORGANIZATION AND MANAGEMENT	10
STAFF ASSIGNED TO WORK ON THE PROGRAM	10
POLICY COMMITTEE	11
FFY2021 PROGRAMMED TRANSPORTATION PROJECTS STATUS REPORT	14
FFY2021 PROGRAMMED TRANSIT PROJECTS STATUS REPORT	24
OPERATION & MAINTENANCE COSTS AND PROJECTIONS	26
FINANACE	31
TRANSPORTATION PROJECTS FOR FFY 2022 - 2025	44
TRANSIT PROJECTS FOR FFY 2022 - 2025	53
DMATS PUBLIC PARTICIPATION PROGRAM	55
PERFORMANCE BASED PLANNING	60
SYSTEM PERFORMANCE AND FREIGHT (PM III)	65
TRANSIT	67
APPROVAL OF THE FFY 2022–2025	70
METROPOLITIAN PLANNING ORGINIZATION SELF-CERTIFICATION	71
APPENDIX A	73
APPENDIX B	78
APPENDIX C	87

Introduction

A Transportation Improvement Program (TIP) is the Dubuque Metropolitan Area Transportation Study (DMATS) 4-year financial implementation program listing of transportation improvement projects eligible for Federal funding. It is DMATS transportation investment program, consisting of capital and operating improvements to the Metropolitan Transportation System. The TIP is multi-modal. It includes investments in various modes such as transit, highway, bicycle, and pedestrian facilities. The TIP is the means of implementing the goals and objectives identified in the DMATS Long-Range Transportation Plan.

The FFY 2022 - 2025 TIP for the DMATS Metropolitan Area is a four-year listing of federal aid eligible transportation projects selected for implementation by the various governmental agencies comprising DMATS, in consultation with, and by approval of the DMATS Policy Board in cooperation with Iowa, Illinois, and Wisconsin Departments of Transportation. The TIP is prepared annually by the DMATS Policy Board and Technical Advisory Committee. DMATS technical work is supported by staff members from the East Central Intergovernmental Association (ECIA).

Prioritization of projects within a project year is done by the implementing agencies with the approval of the Policy Board. Prioritization of Long-Range Transportation Plan projects on a year to year basis is done cooperatively between DMATS and the implementing agencies.

This document contains projects identified for improvement or construction from the DMATS 2045 Long-Range Transportation Plan.

Project Selection Criteria

The projects included in the TIP were selected using the following criteria:

1) The appropriateness of the particular project in relation to the present DMATS goals as follows:

- a) Goal: To develop an efficient, integrated, balanced transportation system. This can be summarized as serving and anticipating travel needs made evident by regional land use patterns. This includes multi-modal development and use, facilitated by coordination of organizational effort to improve goods shipment by air, rail, river, and truck.
- b) Goal: To develop surface transportation facilities. This encompasses the development of a safe, efficient street and highway network; and maintaining access to viable air and rail transportation systems. Transit, bicycles, and pedestrians are accommodated through Complete Streets Policy.
- c) Goal: To work toward the provision of transportation-related facilities that will complement and enhance the current and future transportation network. This includes development of parking facilities, and ancillary facilities. Also included is the provision of amenities for inter-modal usage, such as ride share lots and bus shelters, to reduce congestion and promote a safe, environmentally sound system.
- 2) The appropriateness of the particular project in relation to the best available cost and revenue estimates for the next three fiscal years.
- 3) The input of State, County and City officials, the local transit operators, the private sector, and others as represented through DMATS.
- 4) Consistency of the transportation projects in the TIP with the air quality standards outlined in the State Implementation Plan and with local land use planning and economic development.

A detail Project Scoring Criteria is provided in Appendix A

Relationship of the TIP to Area Planning and Programming

As the primary transportation investment management tool of the DMATS urban planning and programming process, the TIP must reflect the established goals and objectives of the DMATS Long Range Transportation Plan. Applying the criteria described above establishes a link between cost/benefit analysis and planning. Projects are included as the process identifies their feasibility with respect to comparative importance and funding potential. This reinforces the establishment of priorities, as it allows assessment of funding source availability through the out-years of the TIP.

All of the projects contained within the TIP are selected from federal aid eligible projects already contained in the DMATS 2045 Long-Range Transportation Plan or have been sponsored and funded by a state DOT.

The 2015 Fixing America's Surface Transportation Act (FAST Act) sets out the following guidelines for planning:

- Provide a transportation planning program addressing major highway, city street, county road,
 and transit system issues with emphasis on the requirements of the FAST ACT.
- Develop and implement a Long-Range Transportation Plan. Special emphasis should be
 placed on mainstreaming safety and maintenance of existing system in the Long-Range
 Transportation Plan and in the planning processes, which will result from the implementation
 of that plan.
- Stay current on efforts at the federal and state level to identify methods for streamlining the environmental process
- Assist local member jurisdictions and Iowa DOT in any corridor or subarea planning studies, which may be conducted.
- Provide support and technical assistance to local governments and particularly local transit agencies in the area of transportation system management.
- Develop strategies for transportation corridor preservation, road system continuity and spacing, and access control.
- Develop strategies for coordinating land use and transportation development.

- Maintenance of a program for increased citizen/public awareness and involvement in the transportation planning process. Compliance with Title VI of the Civil Rights Act will be accomplished.
- Continuation of a transportation improvement programming process that provides for selecting and prioritizing projects based on objective planning criteria and funding capabilities.

Failure to consider any one of the areas is not reviewable in court.

Abbreviations used in TIP

ADA Americans with Disabilities Act

BRF Bridge Replacement Funds

CBS County Board of Supervisors

CCB County Conservation Board

City City

CMAQ Congestion Mitigation and Air Quality Improvement

CRD Country Road Department

DEMO Federal Demonstration (earmarked) Funds

DISC Discretionary Federal Funds

DMATS Dubuque Metropolitan Area Transportation Study

DOT-Pgm Iowa Department of Transportation

ESP Economic Stimulus Project
FAUS Federal Aid Urban System

FL Federal Lands Highway Program

FM Farm-to-Market Funds

FHWA Federal Highway Administration

FTA Federal Transit Administration

FY Fiscal Year

FFY Federal Fiscal Year

GO BONDS General Obligation Bonds

HSIP Highway Safety Improvement Program

ICAAP Iowa Clean Air Attainment Program

ILL Illustrative Regional Project

ISTEA Intermodal Surface Transportation Efficiency Act of 1991

ITS Intelligent Transportation Systems

JARC Job Access/Reverse Commute

LOCAL Local Funds Only

MAP-21 Moving Ahead for Progress in the 21st Century Act

MFT Motor Fuel Tax

MISC Miscellaneous funding

MPO Metropolitan Planning Organization

MVR Motor Vehicle Revenue

NEPA National Environmental Policy Act

NHPP National Highway Performance Program

NHS National Highway System

O&M Operation & Maintenance

OTHER All other Types

PA Planning Agency (Regional or Metropolitan)

PL Metropolitan Planning

PN Project Number

PRF Primary Road Funds

PTIG Public Transit Infrastructure Grant Fund

RISE Revitalize Iowa's Sound Economy

ROW Right of Way

RPA Regional Planning Affiliation

RUT Road Use Tax

RUTF Road Use Tax Fund

RTP Recreational Trails Program

SBR State Bridge Replacement Program

Section 5307 (former Section 9) FTA Operating/Capital formula funding

Section 5309 (former Section 3) FTA Capital Discretionary funding

Sponsor Agency Sponsor

STA State Transit Assistance (in Iowa)

STBG Surface Transportation Block Grant Program

STBG-HBP Surface Transportation Block Grant Program - Bridge Program

STIP Surface Transportation Improvement Program

TIP Transportation Improvement Program

TA Transportation Alternatives

TAP Transportation Alternatives Program

TANF Temporary Assistance for Needy Families

TEA-21 Transportation Equity Act for the 21st Century

Safe, Accountable, Flexible, Efficient Transportation Equity Act:

SAFETEA-LU

A Legacy for Users

FAST Act Fixing America's Surface Transportation Act

Organization and Management

The Dubuque Metropolitan Area Transportation Study was established on March 25, 1976 through the adoption of Articles of Agreement by the participating organizations in the area. This cooperative, comprehensive, and continuing transportation planning process was established by agreement between the state and local governments in compliance with Section 134 of the United States Code. The planning process is implemented through a committee structure. All committees forward their recommendations to the Policy Committee for consideration. Each committee's responsibilities are summarized below:

Policy Committee - Responsible for establishing overall policy making decisions related to transportation funding priorities, programming of STBG and Transportation Alternative funds, and monitoring the direction of studies of transportation conditions in the metropolitan area.

Technical Advisory Committee - Reviews, studies, and makes recommendations related to technical issues affecting study priorities and the transportation planning and programming process.

Staff Assigned to work on the Program

Transportation Planning Staff

Executive Director	Kelley Deutmeyer
Director of Transportation.	Chandra Ravada
Senior Transportation Planner	Dan Fox

Administrative and Support Staff

Finance Director	 Lisa Weinhold
Support Services Manager-	 - Sarah Berning

Policy Committee

Section 1 (a) Each State Department of Transportation (DOT)

Illinois DOT Doug DeLille (proxy Rob Bates)

Iowa DOT Craig Markley (proxy Sam Shea) (elected to have no vote)

Wisconsin DOT Francis Schelfhout, (proxy Stephen Flottmeyer)

Section 1 (b) County Board of Supervisors

Dubuque County Ann McDonough, (Vice Chair) (proxy Anthony Bardgett)

Grant County Vacant

Jo Daviess County Don Zillig

Section 1 (c) Mayor and six City Council members of the City of Dubuque

Mayor Roy Buol, (Chair)

Council Member Laura Roussell
Council Member Danny Sprank
Council Member Brad Cavanagh
Council Member Susan Faber
Council Member David Resnick
Council Member Ric Jones

Council Member Michael Van Milligen (proxy for City Council)

Council Member Teri Goodmann (proxy for City Council)

Council Member Marie Ware (proxy for City Council)

Council Member John Klostermann (proxy for City Council)

Council Member Wally Wernimont (proxy for City Council)

Council Member Gus Psihoyos (proxy for City Council)

Section 1 (d) Municipality (Chief elected official or designated representative for a township,

municipality or village with at least 2,000 in population but less than 50,000)

Asbury Jim Adams (proxy John Richey)

East Dubuque Kirk VanOstrand (proxy Loras Herrig)
Small Cities Representative Jim Merten (proxy Wayne Kenniker)

Section 1 (e) Regional Planning Organization (chairman or designated representative)

ECIA Beth Bonz (proxy Kelley Deutmeyer)

Southwestern WI Regional

Planning Commission Troy Maggied

Section 1 (f) **Public Transit Authority (2)**

Jule Advisory Board Matt Esser (proxy vacant)

RTA Jay Wickham (proxy Tricia Wagner)

Section 1 (g) Federal Transportation Agencies (Non-Voting)

FHWA Tim C. Marshall (Proxy Darla Hugaboom)

FTA Mokhtee Ahmad (Proxy Gerri Doyle)

Section 1 (h) **Designated representative of any other public board or commission having** jurisdiction in the operation of transportation.

None

**Mike Van Milligen, Maurice Jones, Teri Goodmann, Marie Ware, John Klostermann, Laura Carstens and Gus Psihoyos are the proxy vote for any absent council member from the City of Dubuque.

Technical Advisory Committee

Sec 2 (a) Each State Department of Transportation (DOT)

Illinois DOT Kris Tobin (proxy Rob Bates/Doug Delille)

Iowa DOT Sam Shea (elected to have no vote)

Wisconsin DOT Stephen Flottmeyer (proxy Francis Schelfhout)

Sec 2 (b) Regional Planning Organization (executive director)

ECIA Kelley Deutmeyer (proxy Tricia Wagner)

SW WI Regional

Planning Commission Troy Maggied

Sec 2 (c) City/County Engineers or Commissioners

Dubuque. City of Gus Psihoyos (Chair) (proxy Bob Schiesl)

Dubuque Co. Anthony Bardgett (Vice Chair), (proxy

Russell Weber)

Grant County Dave Lambert
Jo Daviess County Steve Keeffer

Sec. 2 (d) Chief Officer of Municipal or County Zoning Commission

Asbury Beth Bonz

Dubuque, City of Wally Wernimont

Dubuque County Tammy Henry

East Dubuque Loras Herrig

Sec. 2 (e) Federal Transportation Agencies (Non-Voting)

FHWA- IA Darla Hugaboom

FTA IA Gerri Doyle

FHWA.WI Vacant

FHWA IL Betsy Tracy

Sec 2 (f) Chief Administrative Officer of Transit

Jule Russ Stecklein (proxy Jack Ironside)

RTA Tricia Wagner

Sec. 2 (g) Representative of air quality, rail, water transportation, motor carrier etc.

None

FFY2021	Programmed	d Transporta	ation Project	ts Status Re	port

Page 14

DMATS Transportation Improvement Program FY 2022 – 2025

MPO 27 / DMATS

DEMO

ocation ork Codes DP-2100(696)7Y-31	Letting Date						
DP-2100(696)7Y-31							
	FHWA Approved	Total	\$416,000				\$416,000
the city of Dubuque, On Chavanelle Road, from IA 32	8/17/2021	Federal Aid	\$333,000				\$333,000
W Arterial) to Radford Rd	Will be let in FFY 21	Regional					
Outside Services Engineering, Ped/Bike Grade & Development (Page 1) Page 1		Swap					
TIP approved on 11/12/2020							
DP-2100(699)7Y-31	FHWA Approved	Total	\$3,286,250				\$3,286,250
udy and implement traffic management systems.		Federal Aid	\$998,000				\$998,000
Traffic Signals, Outside Services Engineering	executed	Regional	\$800,000				\$800,000
		Swap	\$1,618,250				\$1,618,250
nended on August 13th, 2020							·
DP-C031()6B-31	Submitted	Total	\$5,452,024				\$5,452,024
John Deere Rd: Hwy 3 to Herber Rd, S John Deere Rd:	12/21/2021	Federal Aid	\$5,452,023				\$5,452,023
		Regional					
rade and Pave, Right of Way, Outside Services agineering, Ped/Bike Grade & Dave		Swap					
T OF af OF af	side Services Engineering, Ped/Bike Grade & Pave TP approved on 11/12/2020 P-2100(699)7Y-31 dy and implement traffic management systems. Iffic Signals, Outside Services Engineering ended on August 13th, 2020 P-C031()6B-31 John Deere Rd: Hwy 3 to Herber Rd, S John Deere Rd: Y N of W John Deere Rd S 3400', Peru Rd: S John ere Rd E 700' ande and Pave, Right of Way, Outside Services gineering, Ped/Bike Grade & Company Pave	IP approved on 11/12/2020 P-2100(699)7Y-31 dy and implement traffic management systems. Iffic Signals, Outside Services Engineering Contract got executed Contract got executed	In approved on 11/12/2020 P-2100(699)7Y-31 dy and implement traffic management systems. Iffic Signals, Outside Services Engineering In approved on 11/12/2020 P-2100(699)7Y-31 If HWA Approved Iffic Signals, Outside Services Engineering If Contract got executed If Contract got executed If It is a submitted In approved on 11/12/2021 In approved on 11/12/2021 In approved on 11/12/2021 If It is a submitted In approved on 11/12/2021 If It is a submitted	Iside Services Engineering, Ped/Bike Grade & Swap TIP approved on 11/12/2020 P-2100(699)7Y-31 dy and implement traffic management systems. Iffic Signals, Outside Services Engineering Contract got executed Contract got executed Swap P-C031()6B-31 John Deere Rd: Hwy 3 to Herber Rd, S John Deere Rd: 12/21/2021 Project will be let in FFY 22 Indeed and Pave, Right of Way, Outside Services Pagional Submitted 12/21/2021 Project will be let in FFY 22 Regional Swap P-Goral Aid Regional State Project will be let in FFY 22 Regional Swap	In approved on 11/12/2020 P-2100(699)7Y-31 Indext got executed P-210(10-699)7Y-31 Indext got executed Indext got executed P-210(10-699)7Y-31 Indext got executed Indext	Iside Services Engineering, Ped/Bike Grade & Swap TIP approved on 11/12/2020 P-2100(699)7Y-31 dy and implement traffic management systems. Iffic Signals, Outside Services Engineering Contract got executed Federal Aid \$998,000 Regional \$800,000 Swap \$1,618,250 P-C031()6B-31 John Deere Rd: Hwy 3 to Herber Rd, S John Deere Rd: 'N of W John Deere Rd S 3400', Peru Rd: S John ere Rd E 700' Indee and Pave, Right of Way, Outside Services jineering, Ped/Bike Grade & Samp; Pave Total \$5,452,024 Project will be let in FFY 22 Regional Swap Total \$5,452,024 Project will be let in FFY 22 Regional Swap	In paper over a contract got executed Swap Total \$3,286,250 Federal Aid \$998,000 Federal Aid \$5,452,024 Federal Aid \$5,452,023 Federal A

ILL

Project ID	Project Number	Approval Level		2021	2022	2023	2024	Totals
Sponsor	Location	Letting Date						
STIP ID	Work Codes							
48381	ILL-2100()93-31	In Prep	Total		\$890,000			\$890,000
Dubuque	In the city of Dubuque, On ADMIRAL SHEEHY DR, from	Project will be let in	Federal Aid					
	16th Street to Chaplain Schmitt Veterans Memorial	FFY 22	Regional					
	Grade and Pave		Swap					

NHPP

Project ID	Project Number	Approval Level		2021	2022	2023	2024	Totals
Sponsor	Location	Letting Date						
STIP ID	Work Codes							
38279	NHSX-3()3H-31	FHWA Approved	Total		\$303,000	\$19,806,000	\$436,000	\$20,545,000
Iowa Department of	IA3: 0.7 MI N OF BOY SCOUT RD TO S OF CO RD C9Y	Project will be let in	Federal Aid		\$242,400	\$15,844,800	\$348,800	\$16,436,000
Transportation	IN SAGEVILLE	FFY 23	Regional					
21099	Grade and Pave, Erosion Control, Right of Way		Swap					
45377	BRF-61()38-31	FHWA Approved	Total			\$1,150,000		\$1,150,000
Iowa Department of	US61: GRANDVIEW AVE 1.2 MI S OF US 20 IN DUBUQUE	0	Federal Aid			\$920,000		\$920,000
Transportation	Bridge Replacement	FFY 23	Regional					
21100			Swap					

PL

Project ID	Project Number	Approval Level		2021	2022	2023	2024	Totals
Sponsor	Location	Letting Date						
STIP ID	Work Codes							
13239	RGPL-PA27()PL-31	FHWA Approved	Total	\$136,495	\$135,196	\$135,196	\$135,196	\$542,083
MPO 27 / DMATS	MPO Planning: Transportation Planning in DMATS area		Federal Aid	\$109,196	\$109,196	\$109,196	\$109,196	\$436,784
21091	Trans Planning	On Going	Regional					
			Swap					

PRF

Project ID	Project Number	Approval Level		2021	2022	2023	2024	Totals
Sponsor	Location	Letting Date						
STIP ID	Work Codes							
37926	BRFN-20()39-31	FHWA Approved	Total	\$70,000	\$70,000	\$70,000	\$70,000	\$280,000
Iowa Department of	US20: MISSISSIPPI RIVER IN DUBUQUE (STATE SHARE)		Federal Aid					
Transportation	Bridge Cleaning	On Going	Regional					
			Swap					
37930	BRFN-61()39-31	FHWA Approved	Total	\$20,000	\$20,000	\$20,000	\$20,000	\$80,000
Iowa Department of	US61: MISSISSIPPI RIVER IN DUBUQUE (STATE SHARE)		Federal Aid					
Transportation	Bridge Cleaning	On Going	Regional					
			Swap					
37931	BRFN-61()39-31	FHWA Approved	Total	\$50,000	\$50,000	\$50,000	\$50,000	\$200,000
Iowa Department of	US61: PEOSTA CHANNEL 0.2 MI N OF E 11TH ST IN		Federal Aid					
Transportation	DUBUQUE	On Going	Regional					
	Bridge Cleaning		Swap					
45430	NHSN-20()2R-31	FHWA Approved	Total	\$50,000				\$50,000
Iowa Department of	US20: 0.6 MI E OF THE NORTHWEST ARTERIAL IN		Federal Aid					
Transportation	DUBUQUE	Completed	Regional					
	Slope Improvement	r	Swap					
45428	NHSN-61()2R-31	FHWA Approved	Total	\$100,000				\$100,000
Iowa Department of	US61: 0.6 MI N OF US 151	Project will be let in	Federal Aid					
Transportation	Slope Improvement		Regional					
			Swap					
38229	STPN-52()2J-31	FHWA Approved	Total	\$4,933,000				\$4,933,000
Iowa Department of	US52: US 61/US 151 TO US 20 IN DUBUQUE (SW	Project will be let in	Federal Aid					
Transportation	ARTERIAL) (STATE SHARE)	FFY 21	Regional					
	Pavement Rehab, Erosion Control		Swap					
38228	NHSN-20()2R-31	FHWA Approved	Total		\$428,000			\$428,000
Iowa Department of	US20: SWISS VALLEY RD SW OF DUBUQUE	Project will be let in	Federal Aid					
Transportation	Erosion Control	FFY 22	Regional					
			Swap					
39233	STPN-20()2J-31	FHWA Approved	Total			\$200,000		\$200,000
Iowa Department of	US20: MISSISSIPPI RIVER IN DUBUQUE	Project will be let in	Federal Aid					
Transportation	Traffic Signs	FFY 23	Regional					
			Swap					
39235	STPN-61()2J-31	FHWA Approved	Total			\$200,000		\$200,000
Iowa Department of	US61: MISSISSIPPI RIVER IN DUBUQUE	Project will be let in	Federal Aid					
Transportation	Traffic Signs		Regional					
			Swap					

PRF

Project	Project	Approval Level		2021	2022	2023	2024	Totals
ID	Number	Letting Date						
Sponsor	Location							
STIP ID	Work Codes							
45324	BRFN-20()39-31	FHWA Approved	Total	_			\$450,000	\$450,000
'	US20: MIDDLE BRANCH CATFISH CREEK & CC RR	Project will be let in	Federal Aid	_				
Transportation	0.6MI E OF NW ARTERIAL IN DUBUQUE (EB)	FFY 24	Regional					
	Bridge Deck Overlay		Swap					
45289	BRFN-61()39-31	FHWA Approved	Total				\$14,700,000	\$14,700,000
	US61: PEOSTA CHANNEL 0.2 MI N OF E 11TH ST		Federal Aid					
Transportation	INDUBUQUE	Project will be let in	Regional					
	Bridge Deck Overlay	FFY 24	Swap					

STBG

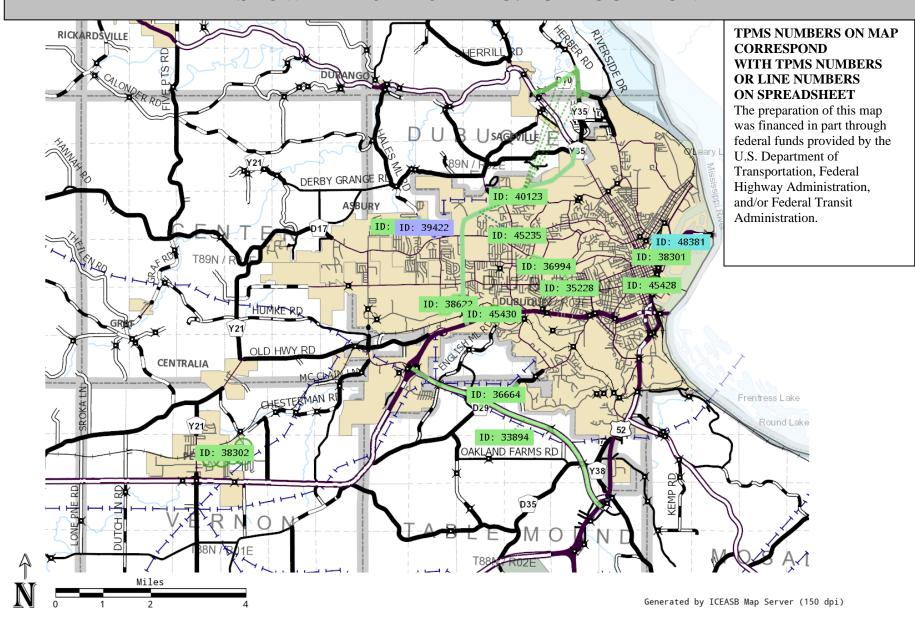
Project ID	Project	Approval Level		2021	2022	2023	2024	Totals
Sponsor	Number	Letting Date						
STIP ID	Location							
	Work Codes							
33894	HDP-2100(679)3C-31	FHWA Approved	Total	\$11,473,436				\$11,473,436
Dubuque	SW Arterial corridor between US 20 to US 151/61, US	Will be let in FFY	Federal Aid	\$578,436				\$578,436
21095	20(MP 4.4884 to 6.3816) and US 151/61 (MP 186.334 to 7.4998).	21	Regional	\$578,436				\$578,436
	Right of Way		Swap					
36993	RGPL-PA27()ST-00		Total	\$1,000,000				\$1,000,000
MPO 27 / DMATS	In DMATS		Federal Aid	\$800,000				\$800,000
21090	regionPlanning		Regional	\$800,000				\$800,000
	Study		Swap					
PA Note: These fun	ds will be used to BUILD Micro simulation model and project i	mplementation for ST	REETS project	,				'
45236	RGPL-PA27()ST-31	Authorized	Total	\$18,750	\$18,750			\$37,500
MPO 27 / DMATS	Transportation Planning		Federal Aid	\$15,000	\$15,000			\$30,000
21097	Trans Planning		Regional	\$15,000	\$15,000			\$30,000
			Swap					
45237	RGPL-PA27()ST-31	Authorized	Total	\$41,666	\$41,666	\$41,666		\$124,998
MPO 27 / DMATS	In the City of Dubuque Study and implement	_	Federal Aid	\$33,333	\$33,333	\$33,333		\$99,999
21098	trafficmanagement systems,		Regional	\$33,333	\$33,333	\$33,333		\$99,999
	Trans Planning		Swap					

STBG-TAP

Project	Project	Approval Level		2021	2022	2023	2024	Totals
ID	Number	Letting Date						
Sponsor	Location							
STIP ID	Work Codes							
38302	TAP-R-5957(602)8T-31	FHWA Approved	Total	\$32,000				\$32,000
Peosta	On Flashing Beacon and Radar Signs, from	8/10/2020	Federal Aid	\$20,000				\$20,000
21093 PeostaCommunity Pkwy to Kalb Ridge St Miscellaneous	Authorized	Regional	\$20,000				\$20,000	
	Miscellaneous		Swap					
35236	TAP-U-0252(604)8I-31	FHWA Approved	Total	\$504,000				\$504,000
Asbury	On Cloie Creek Park Trail, from Burr Oak Dr. to existing	11/16/2021	Federal Aid	\$376,000				\$376,000
21092	trailand from existing trail to Willow Wood Dr.	Authorized	Regional	\$376,000				\$376,000
	Ped/Bike Grade & Drave		Swap					
38301	TAP-U-2100(697)8I-31	FHWA Approved	Total	\$525,000				\$525,000
Dubuque	On Bee Branch Creek Trail Project Phase 1,	12/21/2021	Federal Aid	\$420,000				\$420,000
21094	Grade and Pave		Regional	\$420,000				\$420,000
		Will be let in FFY 22	Swap					

Project	Project	Approval Level		2021	2022	2023	2024	Totals
ID	Number	Letting Date						
Sponsor	Location							
STIP ID	Work Codes							
36994	STBG-SWAP-2100()SG-31	DOT Approved	Total	\$500,000				\$500,0
Dubuque	In the city of Dubuque, On Asbury Rd Improvements, from		Federal Aid					
	St. Ambrose St. to Carter Rd	Will be let in FFY 21	Regional	\$400,000				\$400,0
	Traffic Signals		Swap	\$400,000				\$400,0
36664	STBG-SWAP-2100(687)SG-31	DOT Approved	Total	\$1,432,000				\$1,432,0
Dubuque	In the city of Dubuque, On North Cascade Rd,	10/19/2021	Federal Aid					
	from EdvalLn to US 52 (SW Arterial)		Regional	\$1,432,000				\$1,432,0
	Grade and Pave, Right of Way, Outside ServicesEngineering	Moved to FFY 23	Swap	\$1,432,000				\$1,432,0
35228	STBG-SWAP-2100(698)SG-31	DOT Approved	Total	\$6,000,000	\$3,250,000			\$9,250,0
Dubuque	In the city of Dubuque, On University Ave, from	11/16/2021	Federal Aid					
	Pennsylvania Avenue to Loras Boulevard	On Going	Regional	\$4,960,000	\$2,600,000			\$7,560,
	Pavement Rehab/Widen		Swap	\$4,960,000	\$2,600,000			\$7,560,
45235	STBG-SWAP-2100(702)SG-31	TIP Approved	Total	\$7,999,420				\$7,999,4
Dubuque	In the city of Dubuque, On Northwest Arterial N, ,	4/19/2022	Federal Aid					
	from US20 N 5.15 miles to IA 3 S28 T89 R02E		Regional	\$2,999,420				\$2,999,4
	Pave, Outside Services Engineering	Will be let in FFY 22	Swap	\$2,999,420				\$2,999,4
39422	STBG-SWAP-0252()SG-31	DOT Approved	Total			\$1,600,000		\$1,600,0
Asbury	In the city of Asbury, On Hales Mill Road, from Autumn		Federal Aid					
	Drive to Asbury Road	On schedule	Regional			\$1,000,000		\$1,000,0
	Pavement Rehab		Swap			\$1,000,000		\$1,000,0

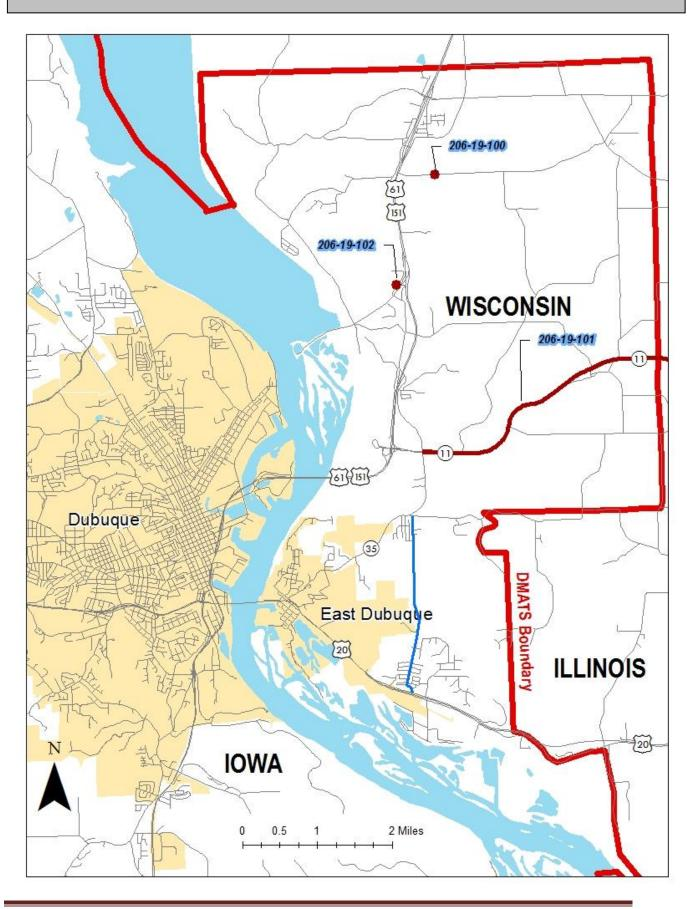
DMATS IOWA FY2021-2024 PROJECT LOCATION MAP

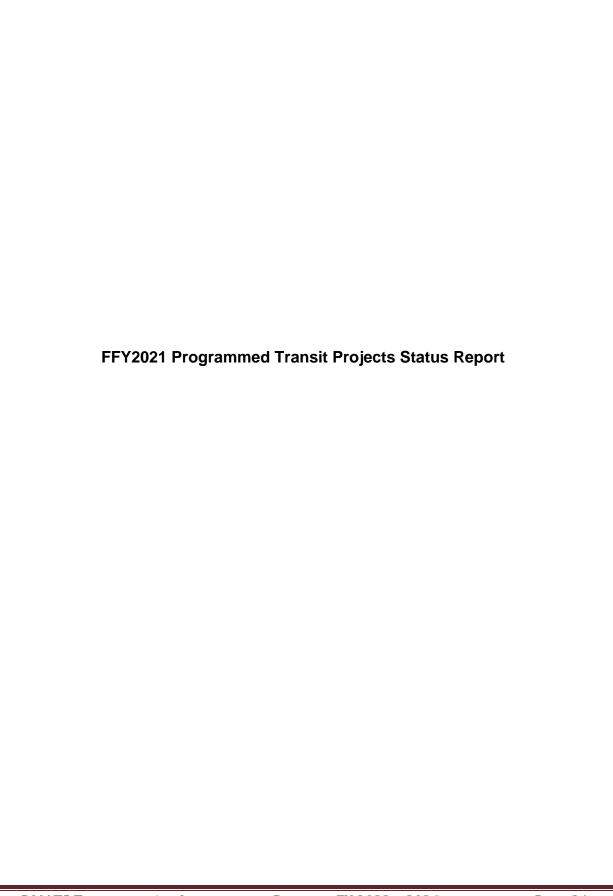


		Dubuque Metropolitian Area Transportation Study (FY 2021-2024							sportation In	sportation Improvement Program)					Final Amended August 13, 2020											
	FFY	7 2021 (Octobe	r 1, 2020 to Se	ptember 30, 202	1)		ILLINOIS											Programmed	Amounts in	1,000						
NO	STATE ID	ТҮРЕ	SPONSOR	COUNTY	ROUTE	PROJECT NO	LOCATION	TYPE WORK	TOTAL	FA	STATE	LOCAL/RG NL	TOTAL	FA	STATE	LOCAL/RG NL	TOTAL	FA	STATE	LOCAL/RG NL	TOTAL	FA	STATE	LOCAL/RG NL	GRAND TOTAL	Status
									2021	2021	2021	2021	2022	2022	2022	2022	2023	2023	2023	2023	2024	2024	2024	2024		
1	0-01291-2005	STP	ILDOT	JoDaviess	US 20	ED-21-01	Mississippi River	Bridge Cleaning	\$ 70,000	\$ 56,000	\$ 14,000														\$ 70,000	IA Lead - this is reimbursement of 50% costs
2	2-93009-1000	STP	ILDOT	District 2	Various	ED-21-02	Districtwide	Bridge Deck Sealing	\$ 164,000	\$ 131,000	\$ 33,000														\$ 164,000	Prpject let on 02/10/2021
3	2-97460-1223	HSIP	ILDOT	District 2	Various	ED-21-03	Districtwide HSIP	Safety	\$ 1,709,000	\$ 1,538,000	\$ 171,000														\$ 1,709,000	
4	2-20432-0100	HSIP/NHPP	ILDOT	JoDaviess	US 20	ED-22-01	US 20 (EB): 0.1 mi W to Frentress Lake Rd & 0.2 mi W to 0.6 mi E of Barge Terminal Rd & US 20 (WB): 0.4 mi W to 0.1 mi E of Barge Terminal Rd	Intersection Reconstruction & Resurfacing					\$ 5,000,000	\$ 2,700,000 / \$ 1,600,000	\$ 700,000										\$ 5,000,000	
5	2-97460-1224	Safety	ILDOT	District 2	Various	ED-22-02	Districtwide HSIP	Safety					\$ 1,342,000	\$ 1,208,000	\$ 134,000										\$ 1,342,000)
6	2-97460-1225	Safety	ILDOT	District 2	Various	ED-23-01	Districtwide HSIP	Safety									\$ 4,342,000	\$ 3,908,000	\$ 434,000						\$ 4,342,000)
7	2-97460-1226	Safety	ILDOT	District 2	Various	ED-24-01	Districtwide HSIP	Safety													\$ 4,342,000	\$ 3,908,000	\$ 434,000		\$ 4,342,000	

		Dubuque Metropolitian Area Transportation Study (FY 2021-2024 Trans								ent Progr	am)												Final A	mended	August 13,	2020
	FI	FY 2021 (Octo	ober 1, 2020 to Sept	tember 30, 2021)			WISCONSIN										Progr	ammed An	nounts in 1	,000						
NO	STATE ID	ТҮРЕ	SPONSOR	COUNTY	CITY	PROJECT NO	LOCATION	TYPE WORK	TOTAL	FA	STATE	LOCAL/ RGNL	TOTAL	FA	STATE	LOCAL RGNL	TOTA	L FA	STATE	LOCA	L/ TOTAL	FA	STATE	LOCA RGN	AL/ GRAND NL TOTAL	
1	5721-00-05 & 75	STBG	Jamestown, Town of	Grant	Jamestown Township	206-19-100	Jimtown Road, Kieler Creek Bridge, P-22-0365	Bridge Replacement	\$ 516		2019 \$ 415	2019 \$ 104	\$ -	\$ -	\$ -	\$ -	\$	- \$	- \$	- \$	- \$ -	\$				Design obligated in 2019, Construction in 2020/2021 (first appeared in 2019-2022 TIP)
2	1706-00-00 & 70	NHP-FAST	WisDOT	Grant	Multiple Towns & Villages	206-19-101	STH 11: Dubuque - Shullsburg (.3 miles east STH 35 to V. Hazel Green)	Pavement Replacement	\$ -	\$ -	\$ -	\$ -	\$ -	\$ -	\$ -	\$ -	\$	- \$	- \$ -	- \$	- \$ -	\$	- \$	- \$	- \$ -	Design obligated in 2018, Construction in 2021/2022 (first appeared in 2019-2022 TIP)
3	1706-01-09	NHS	WisDOT	Grant, Green & Lafayette	Multiple Towns & Villages	206-11-100	STH 11: USH 61 to STH 81 North	Corridor Preservation & Access Study	\$ -	\$ -	\$ -	\$ -	\$ -	\$ -	\$ -	\$ -	\$	- \$	- \$ -	- \$	- \$ -	\$	- \$	- \$	- \$ -	This project has been delayed since the 2013-2016 TIP
4	1202-00-02 & 72	NHS	WisDOT	Grant	Jamestown Township	206-12-100	USH 61: Safety Rest Area #106	Asphalt Pavement Rehabilitation	\$ -	\$ -	\$ -	\$ -	\$ -	\$ -	\$ -	\$ -	\$	- \$	- \$ -	- \$	- \$ -	\$	- \$	- \$	- \$ -	Design obligated in 2012, Construction in 2028 (first appeared in 2013- 2016 TIP)
5	1202-00-30 & 60	NHS	WisDOT	Grant	Jamestown Township		USH 61: Concrete Bridge Deck Overlays B-22 0097 (and paint), 0098, 0099, 0122, 0123, 0124, 0125	Bridge Rehabilitation	\$ -	\$ -	\$ -	\$ -	\$ -	\$ -	\$ -	\$ -	\$	- \$	- \$ -	- \$	- \$ -	\$	- \$	- \$	- \$ -	Design obligated, Construction in 2026/2027, Advanceable (first appeared in 2013- 2016 TIP)
4	1202-00-32 & 62	NHPP	WisDOT	Grant	Jamestown Township	206-19-102	Dubuque - Dickeyville, Eagle Point Bridge, B- 22-0273	Bridge Rehabilitation	\$ -	\$ -	\$ -	\$ -	\$ -	\$ -	\$ -	\$ -	\$	- \$	- \$ -	- \$	- \$ -	\$	- \$	- \$	- \$ -	Design obligated in 2019, Construction in 2022, Advanceable to 2020/2021
5	1202-00-05 & 75	NHP-FAST	WisDOT	Grant	Jamestown Township	206-19-103	US61: Dubuque – Dickeyville (Mississippi River to CTH HH)	Resurface	\$ 893	\$ 714	\$ 179	\$ -	\$ -	\$ -	\$ -	\$ -	\$	- \$	- \$ -	- \$	- \$ -	\$	- \$	- \$	- \$ -	Construction is currently scheduled for LET in 2026, with Construction in 2027.
6	1202-00-80	State Funds	WisDOT	Grant	Jamestown Township	206-19-104	STH 11: Dubuque – Dickeyville (Safety Rest Area 106)	Wastewater Treatment System Upgrade	\$ 310	\$ -	\$ 310	\$ -	\$ -	\$ -	\$ -	\$ -	\$	- \$	- \$ -	- \$	- \$ -	\$	- \$	- \$	- \$ -	Emergency Construction due to shock hazard

DMATS ILLINOIS/WISCONSIN FY2021-2024 PROJECT LOCATION MAP





Fund	Sponsor	Transit # Expense Class Project Type	Desc / Add Ons / Addnl Info		FY21	FY22	FY23	FY24
5007		1000	5007 FTA F	T-1-1	0.000.704			
5307	Dubuque	4228 Operations	5307 FTA Formula Funding	Total FA	2,693,766 1,346,883			1
		Other		SA	1,340,000			
5311	Dubuque	4230	Intercity Bus Marketing Funding (Competitive)	Total	9,375			
0011	Dubuquo	Operations	microny But marroung runaing (compount)	FA	7,500			
		Other		SA	,===			
STA	Dubuque	4628	STA Operating Funding	Total	598,520			
		Operations		FA				
		Other		SA	299,260			
5310	Dubuque	6064	5310 Preventative Maintenance	Total	150,114			
		Operations		FA	120,091			
		Other		SA				
5339	Dubuque	5249	New Project	Total	398,000			
		Capital	11.77 // 0054	FA	338,300			
5000	-	Replacement	Unit #: 2654	SA	000 000			
5339	Dubuque	5252 Capital	New Project	Total FA	398,000			
		Replacement	Unit #: 2658	SA	338,300			1
5339	Dubuque	5248	New Project	Total	398,000			
5559	Dubuque	Capital	New Project	FA	338,300			
		Replacement	Unit #: 2653	SA	000,000			
5339	Dubuque	5250	New Project	Total	398,000			
	2 40 4 4 4 5	Capital		FA	338,300			
			Unit #: 2655	SA				
5339	Dubuque	5253	New Project	Total	398,000			
		Capital		FA	338,300			
		Replacement	Unit #: 2660	SA				

OPERATION & MAINTENANCE COSTS AND PROJECTIONS

Current federal transportation law and regulations require that metropolitan transportation improvement programs include a financial plan that demonstrates how the TIP can be implemented; indicates resources from public and private sources that can be reasonably expected to be available to carry out the program. The process for demonstrating constraint of the TIP document is done by present forecasting revenues and programmed construction costs while considering the funding necessary to operate and maintain the existing federal aid highway system.

The anticipated available revenues and costs to implement the FFY 2022–2024 TIP is developed using City Street finance reports, County secondary road Operation & Maintenance reports, Iowa DOT Operation & Maintenance and funding reports provided by the Iowa DOT.

The DMATS Estimates of available revenue does include all sources of funds utilized to implement the construction projects programmed in the TIP. The IADOT has a set process to generate revenue estimates and these estimates are used in IADOT programming and does provide an assurance that all IADOT projects in DMATS TIP will be fiscally constrained. See below for IADOT revenue estimate process for Five-year Program.

Each year prior to development of the Iowa DOT's Five-Year Program and the Statewide Transportation Improvement Program both state and federal revenue forecasts are completed to determine the amount of funding available for programming. These forecasts are a critical component in the development of the Five-Year Program and as such are reviewed with the Iowa Transportation Commission. The primary sources of state funding to the DOT are the Primary Road Fund and TIME-21 Fund. These state funds are used for the operation, maintenance and construction of the Primary Road System. The amount of funding available for operations and maintenance are determined by legislative appropriations. Additional funding is set aside for statewide activities including engineering costs. The remaining funding is available for right of way and construction activities associated with the highway program.

Along with the state funds, the highway program utilizes a portion of the federal funds that are allocated to the state. A federal funding forecast is prepared each year based on the latest apportionment information available. This forecast includes the various federal programs and identifies which funds are allocated to the Iowa DOT for programming and which funds are directed to locals through the MPO/RPA planning process, Highway Bridge Program and various grant programs. Implementation of a federal aid swap will increase the amount of federal funds that are utilized by the Iowa DOT.

More information of on the Iowa DOT's Five-Year Program can be found at https://iowadot.gov/program_management/Five-Year-Program

The operations and maintenance costs within the DMATS area are analyzed into the following:

- O&M Costs on Federal-Aid Routes for Member Agencies
- Future projections of O&M Costs on Federal-Aid Routes for Member Agencies
- IADOT O&M Expenditures on Primary System
- Member Agencies nonfederal aid revenues
- Member Agencies nonfederal aid revenues projections

O&M Costs on Federal-Aid Routes for Member Agencies

The cities and counties report annually to IADOT on the revenues, operations and maintenance. The data from these reports are used to generate annual operating and maintenance costs. The O&M costs of members agencies to keep the system intact. Table below provides members annual nonfederal aid revenue for FY 2019 for Cities and FY 2020 for Counties.

O&M Costs on Federal-Aid Routes for Member Agencies

DMATS Members	On System Miles	Off System Miles	Per On Sys	Total Roadway Maintenance	Total Operations	Total Maintenance on Fed-Aid Routes	Total Operations on Fed- Aid Routes
ASBURY	3.05	23.87	14.26%	\$446,975	\$95,565	\$50,568	\$10,812
CENTRALIA	0.00	0.73	0.00%	\$3,337	\$3,510	\$0	\$0
DUBUQUE	59.17	199.06	23.09%	\$3,485,393	\$2,765,963	\$798,632	\$633,784
SAGEVILLE	0.38	0.35	51.64%	\$1,528	\$5,756	\$789	\$2,973

PEOSTA	0.84	9.62	8.59%	\$159,142	\$70,833	\$12,776	\$5,687
DUBUQUE COUNTY	301.88	464.60	39.39%	\$4,079,239	\$3,947,477	\$1,609,284	\$1,557,302
TOTAL	365.31	698.24	34.35%	\$8,175,614	\$6,889,103	\$2,472,049	\$2,210,558

Source: 2019 City Street Finance Report - O&M costs, 2020 County Secondary Road O&M Data

Future projections of Operation Costs on Federal-Aid Routes for Member Agencies

The future projections of Operation costs on Federal-Aid Routes for Member Agencies are projected to Fiscal Year (FY) 2025 using 4% inflation for each year using FY 2019 operation costs for cities and FY 2020 operation costs for counties as base year. Table below provides the future projections of Operation Costs on Federal Aid Routes for Member agencies.

Future Projections of Operation Costs on Federal Aid Routes for Member agencies

DMATS Members	2019	2020	2021	2022	2023	2024	2025
ASBURY	\$10,812	\$11,244	\$11,694	\$12,162	\$12,649	\$13,154	\$13,681
CENTRALIA	\$0	\$0	\$0	\$0	\$0	\$0	\$0
DUBUQUE	\$633,784	\$659,135	\$685,501	\$712,921	\$741,438	\$771,095	\$801,939
SAGEVILLE	\$2,973	\$3,092	\$3,216	\$3,344	\$3,478	\$3,617	\$3,762
PEOSTA	\$5,687	\$5,914	\$6,151	\$6,397	\$6,653	\$6,919	\$7,196
DUBUQUE COUNTY	\$1,570,255	\$1,557,302	\$1,619,594	\$1,684,378	\$1,751,753	\$1,821,823	\$1,894,696
TOTAL	\$2,223,511	\$2,236,689	\$2,326,156	\$2,419,202	\$2,515,970	\$2,616,609	\$2,721,274

Source: DMATS

Future projections of Maintenance Costs on Federal-Aid Routes for Member Agencies

The future projections of Maintenance costs on Federal-Aid Routes for Member Agencies are projected to Fiscal Year (FY) 2025 using 4% inflation for each year using FY 2019 operation costs for cities and FY 2020 operation costs for counties as base year. Table below provides the future projections of Maintenance Costs on Federal Aid Routes for Member agencies.

Future Projections of Maintenance Costs on Federal Aid Routes for Member agencies

DMATS Members	2019	2020	2021	2022	2023	2024	2025
ASBURY	\$50,568	\$52,591	\$54,694	\$56,882	\$59,157	\$61,524	\$63,985
CENTRALIA	\$0	\$0	\$0	\$0	\$0	\$0	\$0
DUBUQUE	\$798,632	\$830,577	\$863,800	\$898,352	\$934,286	\$971,658	\$1,010,524

SAGEVILLE PEOSTA	\$789 \$12,776	\$821 \$13,287	\$853 \$13,819		·		,
DUBUQUE COUNTY	\$1,768,288	\$1,609,284	\$1,673,655	\$1,740,601	\$1,810,225	\$1,882,634	\$1,957,939
TOTAL	\$2,631,053	\$2,506,559	\$2,606,821	\$2,711,094	\$2,819,538	\$2,932,320	\$3,049,612

Source: DMATS

IADOT O&M Expenditures on Primary System

IADOT Operation & Maintenance costs on Primary System are provided by IADOT. This data provides the annual Operation & Maintenance costs that IADOT incur on primary system within the DMATS area. Table below provides the O&M expenditures on Primary system from FY 2021 to 2024.

O&M expenditures on Primary system from FY 2021 to 2024

Area	2021	2022	2023	2024
DMATS	\$1,283,276	\$1,324,789	\$1,367,395	\$1,409,273

Source: IADOT

Member Agencies nonfederal aid revenues

The cities and counties report annual to IADOT on the revenues, operations and maintenance. The data from these reports are used to generate annual nonfederal aid revenues. The nonfederal aid revenue provides the other source of funding that DMATS members use to operate and maintain the system. Table below provides members annual nonfederal aid revenue for FY 2019.

Member Agencies nonfederal aid revenues

City	Total RUTF Receipts	Total Other Road Monies Receipts	Total Receipts Service Debt	Total Non- Federal Road Fund Receipts
ASBURY	\$704,191	\$255,750	\$589,627	\$1,549,568
DUBUQUE	\$7,445,877	\$11,116,203	\$0	\$18,562,080
PEOSTA	\$177,889	\$164,206	\$226,476	\$568,571
SAGEVILLE	\$5,516	\$3,590	\$0	\$9,106
TOTAL	\$8,333,473	\$11,539,749	\$816,103	\$20,689,325

County	Dubuque
Property Tax	\$4,453,629
L.O.S.T.	\$4,099,097

RUTF	\$4,903,158
FM xfr Revenue	\$109,547
Time-21 Funds	\$643,037
RISE Runds	\$0
BR Funds	\$17,361
FM Transfer	\$1,762,817
Tx Rfds/Crdts	\$0
Misc. Recs.	\$17,086
Total	\$16,005,733

Source: IADOT

Member Agencies nonfederal aid revenues projections

The future projections of nonfederal aid revenues projections for Member Agencies are projected to Fiscal Year (FY) 2025 using 4% inflation for each year using FY 2019 operation costs for cities and FY 2020 operation costs for counties as base year. Table below provides the future nonfederal aid revenues projections for Member agencies.

Future nonfederal aid revenues projections for Member agencies

DMATS Members	2019	2020	2021	2022	2023	2024	2025
ASBURY	\$1,549,568	\$1,611,551	\$1,676,013	\$1,743,053	\$1,812,775	\$1,885,286	\$1,960,698
DUBUQUE	\$18,562,080	\$19,304,563	\$20,076,746	\$20,879,816	\$21,715,008	\$22,583,609	\$23,486,953
PEOSTA	\$568,571	\$591,314	\$614,966	\$639,565	\$665,148	\$691,754	\$719,424
SAGEVILLE	\$9,106	\$9,470	\$9,849	\$10,243	\$10,653	\$11,079	\$11,522
DUBUQUE COUNTY	\$14,210,537	\$16,005,733	\$16,645,962	\$17,311,800	\$18,004,272	\$18,724,443	\$19,473,421
TOTAL	\$34,899,862	\$37,522,631	\$39,023,536	\$40,584,477	\$42,207,856	\$43,896,171	\$45,652,017

COMPARISONS ON OPERATION & MAINTENANCE AND REVENUES

The O&M projections and revenue projections for DMATS members are compared to analyses if sufficient funds are available for actives other than Operation & Maintenance. Table below provides the comparisons of O&M Projections and Revenue projections.

DMATS Members Comparison between O&M costs and Revenues

DMATS Members	2022	2023	2024	2025
Revenues	\$40,584,477	\$42,207,856	\$43,896,171	\$45,652,017
O&M Projections	\$5,130,297	\$5,335,509	\$5,548,929	\$5,770,886

Source: DMATS

Iowa DOT Five Year Program Funding

IADOT FIVE YEAR PROGRAM	2022	2023	2024	2025
	(\$ millions)			
Revenues				
Primary Road Fund	\$724.00	\$726.30	\$732.50	\$737.00
TIME-21	\$135.00	\$135.00	\$135.00	\$135.00
Miscellaneous	\$25.00	\$25.00	\$25.00	\$25.00
Federal Aid	\$372.70	\$372.70	\$372.70	\$372.70
Total	\$1,256.70	\$1,259.00	\$1,265.20	\$1,269.70
Allocations				
Operations & Maintenance	\$354.00	\$364.80	\$376.70	\$388.50
Miscellaneous Programs	\$45.60	\$45.80	\$46.10	\$46.30
Consultant Services	\$85.00	\$85.00	\$85.00	\$85.00
Contract Maintenance	35.9	36.4	36.9	37.4
Railroad Crossing Protection	\$5.00	\$5.00	\$5.00	\$5.00
Total	\$525.50	\$537.00	\$549.70	\$562.20
Funds Available For ROW/Construction	\$731.20	\$722.00	\$715.50	\$707.50

FINANACE

The FAST ACT requires the DMATS Transportation Improvement Program (TIP) be fiscally constrained. One of the most challenging requirements of the long-range planning and programming process is inclusion of financial planning. The financial element of the Long-Range Transportation Plan (LRTP) and the TIP ensure that the identified projects are prioritized according to reasonably expected financial resources.

Through the visioning process, DMATS has also included illustrative projects in the LRTP and the TIP. Illustrative projects are those for which the funding source is not yet available. Local officials are working to secure funds for these projects. Such projects are properly indicated in the program.

ANNUAL ALLOCATION FEDERAL PROGRAMS

DMATS receives Surface Transportation Block Grants (STBG), Iowa 's Transportation Alternative Program (Iowa's TAP) funds and Metropolitan Planning Program (PL) from IADOT. DMATS also receives STBG and PL funds from ILDOT.

Surface Transportation Block Grant (STBG) Program

This program is designed to address specific issues identified by Congress and provides flexible funding for projects to preserve or improve the condition/performance of transportation facilities, including any federal-aid highways or public road bridges. STBG funding may be utilized on:

- Roadway projects on federal-aid routes
- Bridge projects on any public road
- Transit capital improvements
- Iowa's TAP eligible activities
- Planning activities

IADOT STBG- Swap funds

Iowa targets STBG funding to each of its 27 MPOs and RPAs on an annual basis for programming based on regional priorities. Iowa has implemented a Swap program that allows MPOs and RPAs, at their discretion, to swap targeted federal STBG funding for state Primary Road Fund dollars. Iowa also targets a portion of its STBG funding directly to counties for use on county bridge projects. Iowa's Swap program allows counties, at their discretion, to swap federal STBG funding for state Primary Road Fund dollars. These funds can be used on either on-system or off-system bridges; however, off-system bridge investments must be continued to maintain the ability to transfer the federal STBG set-aside for off-system bridges.

The Iowa DOT does not require matching funds be utilized on Swap projects. MPOs and RPAs can require that project applicants provide matching funds by awarding funding in an amount less than the estimated total project cost, however, the Iowa DOT will not monitor or reimburse those MPO/RPA specific matching requirements.

STBG-Swap funding has expanded? eligibilities over STBG funding and can be awarded on roads with a federal functional classification of Minor Collector or higher in rural areas, all Farm-to-Market routes, and Collector or higher in urban areas. MPOs and RPAs can be more restrictive in their project selection process regarding system eligibility.

DMATS uses a competitive application process to allocate STBG funds according to the LRTP. DMATS programs these funds for the four-year period of the TIP based upon funding targets from the Iowa DOT and projected funding levels. DMATS invites local jurisdictions to submit projects for STBG funds. Staff ranks the projects using a ranking process established by DMATS Board and will submit the project ranking list to the DMATS Policy Board for their final approval (attachment A).

All project costs are developed using year of expenditure dollars. The DMATS members use 4% inflation rate established by DMATS technical advisory board.

DMATS Surface Transportation Program (STBG)-Swap Funds Status from Iowa DOT

Federal Fiscal Year	STP Target	Target Programmed	Un Programmed Balance
FY 21 Qrt II Report Balance			\$13,362,368
2021		\$3,278,436	\$10,083,932
2022	\$2,031,155	\$7,079,420	\$5,035,667
2023	\$1,992,000	\$4,264,046	\$2,763,621
2024	\$1,992,000	\$2,128,954	\$2,626,667
2025	\$1,992,000	\$3,000,000	\$1,618,667

Note: * The STBG-Swap funds for this year are already included in the starting balance

Projects Programmed in TIP & STIP FFY 2022-2025							
Projects	TPMS NO	FFY2021	FFY2022	FFY 2023	FFY 2024	FFY 2025	TOTAL
CITY OF DUBUQUE							
SW Arterial	33894		\$578,436				\$578,436
ITC Transmission Line Relocation	37295	\$400,000					\$400,000
University/Pen/Asbury Roundabouts	35228		\$2,200,000	\$3,231,046	\$2,128,954		\$7,560,000
ITS Improvements on Asbury	36994		\$400,000				\$400,000

STREETS Project Implementation	36993	\$800,000					\$800,000
STREETS Project Administration	45237		\$33,000	\$33,000			\$66,000
NW Arterial	40123		\$4,431,420				\$4,431,420
DUBUQUE COUNTY							
John Deere Rd	40123	\$500,000					\$500,000
John Deere Pro	40123	\$1,000,000					\$1,000,000
John Deere Project Administration	45236		\$15,000				\$15,000
Oakland Farm Rd	48706					\$3,000,000	
ASBURY							
Old Hales Mill rd	39422			\$1,000,000			\$1,000,000
MDST							
Trailer Mounted Portable Changeable Message Sign	48402		\$32,000				\$32,000
Total		\$2,700,000	\$7,657,856	\$4,264,046	\$2,128,954	\$3,000,000	\$16,782,856

ILDOT STBG funds

Illinois targets STBG funding to each of its MPOs on an annual basis for programming based on regional priorities. DMATS uses a competitive application process to allocate STBG funds according to the LRTP. DMATS programs these funds for the four-year period of the TIP based upon funding targets from the Illinois DOT and projected funding levels. DMATS invites local jurisdictions to submit projects for STBG funds. Staff ranks the projects using a ranking process established by DMATS Policy Board and will submit the project ranking list to the DMATS Policy Board for their final approval (attachment A).

All project costs are developed using year of expenditure dollars. The DMATS members use 4% inflation rate established by DMATS Technical Advisory Board.

DMATS Surface Transportation Program (STBG) Funds Status from ILLNOIS DOT

Federal Fiscal Year	STP Target	Target Programmed	Un Programmed Balance
Balance as of (6/	23/2020)		\$334,134
2022	\$23,138	\$0	\$357,272
2023	\$23,318	\$0	\$380,590
2024	\$23,318	\$0	\$403,908
2025	\$23,318	\$0	\$427,226

Projects Program				
Projects	FFY2022	FFY2025		
	\$0	\$0	\$0	\$0
Total	\$0	\$0	\$0	\$0

Iowa's Transportation Alternative Program (Iowa's TAP)

Iowa's Transportation Alternatives Program (TAP) is a new iteration of the program that was included in Moving Ahead for Progress in the 21st Century Act (MAP-21), a transportation authorization act which was in effect from 2013 to 2015. The MAP-21 program redefined the former Transportation Enhancements (TE) activities and consolidated these eligibilities with the former Safe Routes to School (SRTS) program, Recreational Trails Program (RTP) and some types of projects that were previously funded through the discretionary National Scenic Byways (NSB) program which were all originally authorized under the Intermodal Surface Transportation Efficiency Act of 1991 (ISTEA) and continued through two successive laws, TEA-21 and SAFETEA-LU. The most recent transportation authorization act, Fixing America's Surface Transportation (FAST) Act, was enacted in 2015. This act placed further restrictions on the selection of projects for funding under the federal TAP program structure which has led Iowa to implement a modified version of the federal program.

On September 13, 2016, the Iowa Transportation Commission endorsed continuing to allow Iowa's Transportation Management Areas (TMAs), which include the Iowa portions of the metropolitan planning areas surrounding Davenport, Des Moines, and Council Bluffs; Metropolitan Planning Organizations (MPOs); and Regional Planning Affiliations (RPAs) to select the vast majority of projects eligible for this program through a regionally administered

selection process. Under previous transportation authorization acts and in support of the state's history of encouraging regional planning through these organizations, a majority of funding is distributed to the TMAs, MPOs, and RPAs to directly select projects locally. With the goal of distributing funding as equitably as possible across the state, the Iowa DOT retains \$1 million annually to administer a Statewide TAP program, geared toward statewide or multi-regional projects, while targeting the remaining funding to the TMAs, MPOs, and RPAs through the Local Projects TAP program.

DMATS invites local jurisdictions to submit projects for TAP funds. Staff ranks the projects using a ranking process established by DMATS Policy Board and will submit the project ranking list to the DMATS Policy Board for their final approval (attachment B).

DMATS Transportation Alternative Program (TAP) Funds Status

Federal Fiscal Year	TAP Targets	TAP Flex Targets	Programmed	Un Programmed
FY 21 Qrt II Report Balance				\$626,174
2021			\$242,863	\$383,311
2022	\$103,450	\$78,801	\$610,000	-\$44,438
2023	\$103,000	\$79,000	\$500,000	-\$362,438
2024	\$103,000	\$79,000	\$0	-\$180,438
2025	\$103,000	\$79,000	\$0	\$1,562

^{*}Balances has been adjusted based on project changes

Projects	TPMS NO	FFY 2021	FFY 2022	FFY 2023	FFY 2024	FFY 2025	TOTAL
Chavenelle Road Hike/Bike Trail	34362	\$242,863					\$242,863
Bee Branch Creek Trail – Phase 1	38301		\$420,000				\$420,000
Heritage Trail Hard Surfacing	48403			\$500,000			\$500,000
JFK Improvements (safe routes to School)	48705		\$190,000				\$190,000
Total		\$242,863	\$610,000	\$500,000	\$0	\$0	\$1,352,863

FEDERAL PROGRAMS

Projects identified in local TIPs utilize a number of different sources of federal funding. While some FHWA funds are distributed by statutory formulas, other funds are "discretionary" (congressionally earmarked). The primary sources of FHWA funding to Iowa, which are in part used to fund local efforts, include:

Congestion Mitigation and Air Quality Improvement Program (CMAQ) – CMAQ provides flexible funding for transportation projects and programs tasked with helping to meet the requirements of the Clean Air Act. These projects can include those that reduce congestion and improve air quality.

Demonstration funding (DEMO) - Demonstration funding is a combination of different programs and sources. FHWA administers discretionary programs through various offices representing special funding categories. An appropriation bill providing money to a discretionary program, through special congressionally directed appropriations, or through legislative acts such as the American Recovery and Reinvestment Act of 2009 (ARRA).

Highway Safety Improvement Program (HSIP) - This is a core federal-aid program that funds projects with the goal of achieving a significant reduction in traffic fatalities and serious injuries on public roads. Portions of these funds are set aside for use on high-risk rural roads and railway-highway crossings.

Metropolitan Planning Program (**PL**) - FHWA provides funding for this program to the State of Iowa, Illinois and Wisconsin based on urbanized area population. The funds are dedicated to support transportation planning efforts in urbanized areas of more than 50,000 persons. The PL received from each state will be used in respective state areas within DMATS boundary.

National Highway Performance Program (NHPP) - NHPP funds are available to be used on projects that improve the condition and performance of the National Highway System (NHS) including some state and U.S. highways and interstates.

STBG Bridge Program (**STBG-HBP**) in Iowa — While the Highway Bridge Program was eliminated in MAP-21 a portion of Iowa's STBG will continue to be targeted directly to counties and dedicated specifically to county bridge projects. A portion of these funds are required to be obligated on off-system bridges. The remaining funds can be used on either on or off system bridges.

Iowa's Transportation Alternatives Program (Iowa's TAP) - The FAST Act eliminates the MAP-21 Transportation Alternatives Program (TAP) and replaces it with a set-aside of Surface Transportation Block Grant (STBG) program funding for Transportation Alternatives (TA). These set-aside funds include all projects and activities that were previously eligible under TAP, encompassing a variety of smaller-scale transportation projects such as pedestrian and bicycle facilities, recreational trails, safe routes to school projects, community improvements such as historic preservation and vegetation management, and environmental mitigation related to storm water and habitat connectivity. It is important to note that some types of projects eligible under the SAFETEA-LU program Transportation Enhancements are no longer eligible, or have modified eligibility, under the TAP. All projects completed using TAP funds should be verified to ensure compatibility with TAP eligibility.

Federal Lands and Tribal Transportation Programs (FLHP) — The Federal Lands Transportation Program and Federal Lands Access Program provide funding for projects that improve access within, and to, federal lands. Federal Lands Access Program funding will be distributed through a grant process where a group of FHWA, Iowa DOT, and local government representatives will solicit, rank, and select projects to receive funding. The Tribal Transportation Program continues the Indian Reservation Road program and will distribute funds based on formula comprised of tribal population, road mileage, and average funding under SAFETEA-LU.

STATE FUNDING PROGRAMS

In addition to the distribution of Federal-aid formula funds, the Iowa Department of Transportation administers several grant programs through application processes that need to be documented in the TIP. They include the following:

City Bridge Program- A portion of STBG funding dedicated to local bridge projects is set aside for the funding of bridge projects within cities. Eligible projects need to be classified as structurally deficient or functionally obsolete. Projects are rated and prioritized by the Office of Local Systems with awards based upon criteria identified in the application processes. Projects awarded grant funding are subject to a federal-aid obligation limitation of \$1 million. Iowa has implemented a Swap program that allows cities, at their discretion, to swap federal STBG funding for state Primary Road fund dollars.

Highway Safety Improvement Program – **Secondary** (HSIP-Secondary). This program is funded using a portion of Iowa's Highway Safety Improvement Program apportionment. It funds safety projects on rural roadways. Funding targeted towards these local projects is eligible to be swapped for Primary Road Fund dollars.

Iowa Clean Air Attainment Program (ICAAP)- The ICAAP funds projects that are intended to maximize emission reductions through traffic flow improvements, reduced vehicle-miles of travel, and reduced single-occupancy vehicle trips. This program utilizes \$4 million of Iowa's CMAQ apportionment. Funding targeted towards these local projects is eligible to be swapped for Primary Road Fund dollars.

Recreational Trail Program - This program provides federal funding for both motorized and nonmotorized trail projects and is funded through a takedown from Iowa's TAP funding. The decision to participate in this program is made annually by the Iowa Transportation Commission. **Iowa's Transportation Alternatives Program** -This program targets STBG funding to MPOs and RPAs to award to locally sponsored projects that expand travel choices and improve the motorized and non-motorized transportation experience.

FEDERAL TRANSIT ADMINISTRATION FUNDING SOURCE

ANNUAL ALLOCATION FEDERAL PROGRAMS

Jule Transit receives FTA Section 5310 — Enhanced Mobility of Seniors and Individuals with Disabilities, FTA Section 5311- Nonurbanized Area Formula Grant Program and FTA Section 5307- Urbanized Area Formula Grant Program from Transit Administration (FTA) annually.

FTA Section 5310 — Enhanced Mobility of Seniors and Individuals with Disabilities: Provides FTA funding (through the States) for transit capital assistance to private, non-profit human service organizations for the purchase of vehicles to transport elderly and disabled individuals.

FTA Section 5311- Nonurbanized Area Formula Grant Program: Provides FTA funding (through the States) for rural and small urban transit and paratransit assistance, capital improvements, and operating assistance. These funds are distributed to transit authorities and nonurbanized areas.

FTA Section 5307- Urbanized Area Formula Grant Program: Provides Federal Transit Administration (FTA) funding to urbanized areas. This funding can be spent on public transit and paratransit capital improvements, operating assistance, and preventive maintenance.

JULE TRANSIT FTA Funds Status

Funding Programs for		Programmed Amounts								
Jule Transit	FFY	FFY 21		Y 22	FF	Y 23	FFY 24			
	Total	Fed Aid	Total	Fed Aid	Total	Fed Aid	Total	Fed Aid		
5310	\$150,114	\$120,091								
5311	\$9,375	\$7,500								
5307	\$2,693,766	\$1,346,883								
STA	\$598,520									
Total	\$3,451,775	\$1,474,474	\$0	\$0	\$0	\$0	\$0	\$0		

Source: DMATS

FEDERAL PROGRAMS

Section 5303. Metropolitan Planning - These funds are distributed to the states based on population and population densities of urbanized areas. DMATS programs these funds according to the sub-allocation notifications distributed each January by the Illinois DOT and February by the Iowa DOT. ECIA provides the local match for these funds through its membership dues.

Section 5307. Urbanized Area Formula Grants - Section 5307 is a formula grant program for urbanized areas providing capital, operating, and planning assistance for mass transportation. These funds are distributed to the states based on population and population densities of urbanized areas. Jule Transit matches these funds through local funds and statewide transit assistance (STA).

Section 5309. Capital Investment Grants and Loans - These funds are available to Iowa based on Congressional earmarks. They may be used for only transit capital improvements on an 80% federal – 20% non-federal basis. (83% federal for ADA accessible vehicles and 90% for special equipment to meet clean air regulations)

Public Transit Equipment and Facilities Management System (PTMS) is one of the seven management systems that were mandated under the Intermodal Surface Transportation Efficiency Act of 1991 (ISTEA). The PTMS committee was formed by Iowa DOT in conjunction with the Iowa Public Transit Association (IPTA), who had expressed interest in developing a "more objective" method of selecting projects to be funded out of statewide earmarked funds. The PTMS Committee developed and recommended the current PTMS prioritization process and associated policies, which were, in turn, endorsed by the transit association and adopted by the Iowa DOT.

In order to be considered under PTMS, capital projects must be programmed for Section 5309 funding in the current year of the approved STIP.

Jule Transit provides the matching funds for these projects through local resources. All projects listed in the TIP have matching funds allocated in the City of Dubuque's annual five-year Capital Improvement Program unless otherwise noted.

SUMMARY OF COSTS AND FEDERAL AID

Over all the costs and federal aid for project programmed in the TIP are divided basing on the location of the project and the source of funding for project in Iowa.

YEAR	FUNDIN G	DEMO	NHPP	PRF	PL	ILL	STBG	STBG-TAP	SWAP- STBG	TOTAL
	TOTAL	\$14,123,443	\$340,000	\$ 588,000	\$213,462	\$890,000	\$ 11,573,852	\$ 2,441,257	\$3,191,799	\$19,238,370
	FA	\$5,452,023	\$272,000		\$160,163		\$ 658,769	\$ 1,110,000	\$ 2,600,000	\$ 4,800,932
FFY 2022	SWAP	\$4,431,420					\$ 658,769	\$ 1,110,000		\$ 1,768,769
	REGION AL	\$4,431,420							\$ 2,600,000	\$ 2,600,000
	TOTAL		\$21,335,000	\$ 540,000	\$134,513		\$41,666		\$5,553,330	\$ 27,604,509
	FA		\$17,068,000		\$108,513		\$33,333		\$4,231,046	\$21,440,892
FFY 2023	SWAP						\$33,333			\$ 33,333
	REGION								¢ 4 221 046	\$ 4.221.046
	AL								\$4,231,046	\$ 4,231,046
	TOTAL		\$399,000	\$ 11,474,000	\$134,513				\$2,604,871	\$ 14,612,384
	FA		\$319,200		\$108,513				\$2,128,954	\$ 2,556,667
FFY 2024	SWAP									\$ -
	REGION AL								\$ 2,128,654	\$ 2,128,654
	TOTAL			\$ 1,147,000	\$134,513			<u> </u>	\$3,000,000	\$ 4,281,513
	FA				\$108,513				\$3,000,000	\$ 3,108,513
FFY 2025	SWAP									\$ -
	REGION AL								\$ 3,000,000	\$ 3,000,000

Over all the costs and federal aid for project programmed in the TIP are divided basing on the location of the project and the source of funding for project in Illinois.

Funding]	Programmed A	mo	unts in 1,000						
Programs for	FY 22			FY 23				FY 24			FY 25			
	Total Fed Aid		Total	Fed Aid			Total		Fed Aid	Total		Fed Aid		
HSIP	\$ 9,825,000	\$	7,043,000											
Safety	\$ 27,000	\$	24,000	\$ 3,613,000	\$	3,251,000	\$	4,182,000	\$	3,764,000	\$	4,182,000	\$	3,764,000
Total	\$ 9,852,000	\$	7,067,000	\$ 3,613,000	\$	3,251,000	\$	4,182,000	\$	3,764,000	\$	4,182,000	\$	3,764,000

DMATS Transportation Improvement Program (TIP) Transportation Projects for FFY
2022 - 2025

DEMO

Project ID	Project Number	Approval Level		2022	2023	2024	2025	Totals
Sponsor	Location	Letting Date						
STIP ID	Work Codes							
40123	HDP-C031(110)3C-31	Draft TIP	Total	\$14,123,443				\$14,123,443
Dubuque County	Improvements to Northwest Arterial/D10/S John Deere	Approved	Federal Aid	\$5,452,023				\$5,452,023
	Road	12/21/2021	Regional	\$4,431,420				\$4,431,420
	Grade and Pave, Traffic Signals, Right of Way, Outside Services Engineering, Ped/Bike Grade & Development (1988)		Swap	\$4,431,420				\$4,431,420

ILL

Project ID	Project Number	Approval Level		2022	2023	2024	2025	Totals
Sponsor	Location	Letting Date						
STIP ID	Work Codes							
48381	ILL-2100()93-31	Draft TIP	Total	\$890,000				\$890,000
Dubuque	In the city of Dubuque, Chaplain Schmitt Island Trail	Approved	Federal Aid					
	Connection, from 16th Street to Chaplain Schmitt Veterans Memorial		Regional					
	Grade and Pave		Swap					

NHPP

Project ID	Project Number	Approval Level		2022	2023	2024	2025	Totals
Sponsor	Location	Letting Date						
STIP ID	Work Codes							
38279	NHSX-3()3H-31	Draft TIP	Total	\$340,000	\$19,853,000	\$399,000		\$20,592,000
Iowa Department of	IA3: 0.7 MI N OF BOY SCOUT RD TO S OF CO RD C9Y	Approved	Federal Aid	\$272,000	\$15,882,400	\$319,200		\$16,473,600
Transportation II	IN SAGEVILLE		Regional					
	Grade and Pave, Erosion Control, Right of Way		Swap					
45377	BRF-61()38-31	Draft TIP	Total		\$1,482,000			\$1,482,000
Iowa Department of	US61: GRANDVIEW AVE 1.2 MI S OF US 20 IN DUBUQUE	Approved	Federal Aid		\$1,185,600			\$1,185,600
Transportation	Bridge Replacement		Regional					
			Swap					

PL

Project ID	Project Number	Approval Level		2022	2023	2024	2025	Totals
Sponsor	Location	Letting Date						
STIP ID	Work Codes							
13239	RGPL-PA27()PL-31	Draft TIP	Total	\$213,462	\$134,513	\$134,513		\$482,488
MPO 27 / DMATS	MPO Planning: Transportation Planning in DMATS area	Approved	Federal Aid	\$160,163	\$108,513	\$108,513		\$377,189
	Trans Planning		Regional					
			Swap					

PRF

Project ID	Project Number	Approval Level		2022	2023	2024	2025	Totals
Sponsor	Location	Letting Date						
STIP ID	Work Codes							
37926	BRFN-20()39-31	Draft TIP	Total	\$70,000	\$70,000	\$70,000	\$70,000	\$280,000
Iowa Department of	US20: MISSISSIPPI RIVER IN DUBUQUE (STATE SHARE)	Approved	Federal Aid					
Transportation	Bridge Cleaning		Regional					
			Swap					
37930	BRFN-61()39-31	Draft TIP Approved	Total	\$20,000	\$20,000	\$20,000	\$20,000	\$80,000
Iowa Department of Transportation	US61: MISSISSIPPI RIVER IN DUBUQUE (STATE SHARE)	Арргочеа	Federal Aid					
Transportation	Bridge Cleaning		Regional	_				
37931	BRFN-61()39-31	Draft TIP	Swap	\$50,000	\$50,000	\$55,000	\$57,000	\$212,000
lowa Department of	US61: PEOSTA CHANNEL 0.2 MI N OF E 11TH ST IN	Approved	Federal Aid	\$50,000	\$50,000	\$55,000	\$57,000	\$212,000
Transportation	DUBUQUE		Regional					
	Bridge Cleaning		Swap					
38228	NHSN-20()2R-31	Draft TIP	Total	\$448,000				\$448,000
Iowa Department of	US20: SWISS VALLEY RD SW OF DUBUQUE	Approved	Federal Aid					
Transportation	Erosion Control		Regional					
			Swap					
39233	STPN-20()2J-31	Draft TIP	Total		\$200,000			\$200,000
Iowa Department of	US20: MISSISSIPPI RIVER IN DUBUQUE	Approved	Federal Aid					
Transportation	Traffic Signs		Regional	_				
			Swap					
39235	STPN-61()2J-31	Draft TIP	Total		\$200,000			\$200,000
Iowa Department of Transportation	US61: MISSISSIPPI RIVER IN DUBUQUE	Approved	Federal Aid					
Transportation	Traffic Signs		Regional					
			Swap					
45324	BRFN-20()39-31	Draft TIP Approved	Total			\$657,000		\$657,000
Iowa Department of Transportation	US20: MIDDLE BRANCH CATFISH CREEK & CC RR 0.6 MI E OF NW ARTERIAL IN DUBUQUE (EB)	7,5510100	Federal Aid					
- ranoportanon	Bridge Deck Overlay		Regional Swap	-				
45289	BRFN-61()39-31	Draft TIP	Total			\$10,672,000		\$10,672,000
Iowa Department of	US61: PEOSTA CHANNEL 0.2 MI N OF E 11TH ST IN	Approved	Federal Aid			ψ10,012,000		ψ10,072,000
Transportation	DUBUQUE		Regional					
	Bridge Deck Overlay		Swap					
48600	BRFN-61()39-31	Draft TIP	Total				\$1,000,000	\$1,000,000
Iowa Department of	US61: MISSISSIPPI RIVER IN DUBUQUE (STATE SHARE)	Approved	Federal Aid					
Transportation	Bridge Painting		Regional					
			Swap					

STBG

Project ID	Project Number	Approval Level		2022	2023	2024	2025	Totals
Sponsor	Location	Letting Date						
STIP ID	Work Codes							
33894	HDP-2100(679)3C-31	Draft TIP	Total	\$11,473,436				\$11,473,436
Dubuque	SW Arterial corridor between US 20 to US 151/61, US 20	Approved	Federal Aid	\$578,436				\$578,436
	(MP 4.4884 to 6.3816) and US 151/61 (MP 186.334 to 7.4998).		Regional	\$578,436				\$578,436
	Right of Way		Swap					
48402	RGPL-2100()ST-31	Draft TIP	Total	\$40,000				\$40,000
	In the city of Dubuque, Trailer Mounted Portable	Approved	Federal Aid	\$32,000				\$32,000
	Changeable Message Sign	_	Regional	\$32,000				\$32,000
	Miscellaneous		Swap					
45236	RGPL-PA27()ST-31	Draft TIP	Total	\$18,750				\$18,750
MPO 27 / DMATS	Transportation Planning	Approved	Federal Aid	\$15,000				\$15,000
	Trans Planning		Regional	\$15,000				\$15,000
			Swap					
45237	RGPL-PA27()ST-31	Draft TIP	Total	\$41,666	\$41,666	i		\$83,332
MPO 27 / DMATS	In the City of Dubuque Study and implement traffic	Approved	Federal Aid	\$33,333	\$33,333			\$66,666
	management systems,		Regional	\$33,333	\$33,333			\$66,666
	Trans Planning		Swap					

STBG-TAP

Project ID	Project Number	Approval Level		2022	2023	2024	2025	Totals
Sponsor	Location	Letting Date						
STIP ID	Work Codes							
48705	TAP-U-2100()8I-31	Submitted	Total	\$416,257				\$416,257
Dubuque	In the city of Dubuque, On John F Kennedy, from Northwest		Federal Aid	\$190,000				\$190,000
	Arterial S to Asbury Rd		Regional	\$190,000				\$190,000
	Ped/Bike Miscellaneous		Swap					
38301	TAP-U-2100(697)8I-31	Draft TIP	Total	\$525,000				\$525,000
Dubuque	On Bee Branch Creek Trail Project Phase 1,	Approved	Federal Aid	\$420,000				\$420,000
	Grade and Pave	12/21/2021	Regional	\$420,000				\$420,000
			Swap					
48403	TAP-U-C031()8I-31	Draft TIP	Total	\$1,500,000				\$1,500,000
Dubuque County	On Heritage Trail, from Rupp Hollow Rd W 4 miles to	Approved	Federal Aid	\$500,000				\$500,000
Conservation Board	Burtons Furnace Rd		Regional	\$500,000				\$500,000
	Pave		Swap					

SWAP-STBG

Project ID	Project Number	Approval Level		2022	2023	2024	2025	Totals
Sponsor	Location	Letting Date						
STIP ID	Work Codes							
36994	STBG-SWAP-2100()SG-31	Draft TIP	Total	\$500,000				\$500,000
Dubuque	In the city of Dubuque, On Asbury Rd Improvements, from	Approved	Federal Aid					
	St. Ambrose St. to Carter Rd		Regional	\$400,000				\$400,000
	Traffic Signals		Swap	\$400,000				\$400,000
35228	STBG-SWAP-2100(698)SG-31	Draft TIP	Total	\$2,691,799	\$3,953,330	\$2,604,871		\$9,250,000
Dubuque	In the city of Dubuque, On University Ave, from	Approved	Federal Aid					
	Pennsylvania Avenue to Loras Boulevard	11/16/2021	Regional	\$2,200,000	\$3,231,046	\$2,128,954		\$7,560,000
	Pavement Rehab/Widen		Swap	\$2,200,000	\$3,231,046	\$2,128,954		\$7,560,000
39422	STBG-SWAP-0252()SG-31	Draft TIP	Total		\$1,600,000			\$1,600,000
Asbury	In the city of Asbury, On Hales Mill Road, from Autumn	Approved	Federal Aid					
	Drive to Asbury Road		Regional		\$1,000,000			\$1,000,000
	Pavement Rehab		Swap		\$1,000,000			\$1,000,000
48706	STBG-SWAP-C031()SK-31	In Prep	Total				\$3,000,000	\$3,000,000
Dubuque County	On OAKLAND FARMS RD, CATFISH CREEK, from Military		Federal Aid					
	rd to Whitetop Rd		Regional				\$3,000,000	\$3,000,000
	Pavement Rehab		Swap				\$3,000,000	\$3,000,000

Revised 09-09-2021

STBG-TAP

Project NumberLocation	Approval Level		2022	2023	2024	2025	Totals
Work Codes	Letting Date						
TAP-U-0252(604)8I-31	Submitted	Total	\$453,225				\$453,225
In the city of Asbury, Cloie Creek Park trail: Burr Oak Dr. to	11/16/2021	Federal Aid	\$325,225				\$325,225
ex. trail and ex. trail to Willow Wood Dr		Regional	\$325,225				\$325,225
Ped/Bike Grade & Pave		Swap					
	Work Codes TAP-U-0252(604)8I-31 In the city of Asbury, Cloie Creek Park trail: Burr Oak Dr. to ex. trail and ex. trail to Willow Wood Dr	Work Codes TAP-U-0252(604)8I-31 In the city of Asbury, Cloie Creek Park trail: Burr Oak Dr. to ex. trail and ex. trail to Willow Wood Dr Letting Date 11/16/2021	Work Codes Letting Date TAP-U-0252(604)8I-31 In the city of Asbury, Cloie Creek Park trail: Burr Oak Dr. to ex. trail and ex. trail to Willow Wood Dr Ped/Bike Grade & Dr. Paye	Work Codes Letting Date TAP-U-0252(604)8I-31 In the city of Asbury, Cloie Creek Park trail: Burr Oak Dr. to ex. trail and ex. trail to Willow Wood Dr Ped/Bike Grade & Amp: Paye	Work Codes Letting Date TAP-U-0252(604)8I-31 In the city of Asbury, Cloie Creek Park trail: Burr Oak Dr. to ex. trail and ex. trail to Willow Wood Dr Ped/Bike Grade & Amp: Paye	Work Codes Letting Date TAP-U-0252(604)8I-31 In the city of Asbury, Cloie Creek Park trail: Burr Oak Dr. to ex. trail and ex. trail to Willow Wood Dr Ped/Bike Grade & Dr. Paye Letting Date Submitted Total \$453,225 Federal Aid \$325,225 Regional \$325,225	Work Codes Letting Date TAP-U-0252(604)8I-31 In the city of Asbury, Cloie Creek Park trail: Burr Oak Dr. to ex. trail and ex. trail to Willow Wood Dr Ped/Bike Grade & Amp: Paye

Amendment 10-14-2021

DEMO

Project NumberLocation	Approval Level		2022	2023	2024	2025	Totals
Work Codes	Letting Date						
HDP-C031(110)3C-31	Submitted	Total	\$5,452,023				\$5,452,023
Improvements to Northwest Arterial/D10/S John Deere	3/15/2022	Federal Aid	\$5,452,023				\$5,452,023
Road		Regional					
Grade and Pave, Traffic Signals, Right of Way, Outside Services Engineering, Ped/Bike Grade & Dry Pave		Swap					
	Work Codes HDP-C031(110)3C-31 Improvements to Northwest Arterial/D10/S John Deere Road Grade and Pave, Traffic Signals, Right of Way, Outside	Work Codes HDP-C031(110)3C-31 Improvements to Northwest Arterial/D10/S John Deere Road Grade and Pave, Traffic Signals, Right of Way, Outside	Work Codes HDP-C031(110)3C-31 Improvements to Northwest Arterial/D10/S John Deere Road Grade and Pave, Traffic Signals, Right of Way, Outside Letting Date Total Federal Aid Regional Swap	Work Codes Letting Date HDP-C031(110)3C-31 Improvements to Northwest Arterial/D10/S John Deere Road Grade and Pave, Traffic Signals, Right of Way, Outside Letting Date Submitted Total \$5,452,023 Federal Aid \$5,452,023 Regional Swap	Work Codes Letting Date HDP-C031(110)3C-31 Improvements to Northwest Arterial/D10/S John Deere Road Grade and Pave, Traffic Signals, Right of Way, Outside Letting Date Submitted Total \$5,452,023 Federal Aid \$5,452,023 Regional Swap	Work Codes Letting Date HDP-C031(110)3C-31 Improvements to Northwest Arterial/D10/S John Deere Road Grade and Pave, Traffic Signals, Right of Way, Outside Letting Date Submitted Total \$5,452,023 Federal Aid \$5,452,023 Regional Swap	Work Codes Letting Date HDP-C031(110)3C-31 Improvements to Northwest Arterial/D10/S John Deere Road Grade and Pave, Traffic Signals, Right of Way, Outside Letting Date Submitted Total \$5,452,023 Federal Aid \$5,452,023 Regional Swap

DOT Note: Project received 2019 BUILD award

SWAP-STBG

Project ID	Project NumberLocation	Approval Level		2022	2023	2024	2025	Totals
Sponsor	Work Codes	Letting Date						
STIP ID								
45235	STBG-SWAP-2100(702)SG-31	Submitted	Total	\$8,180,000				\$8,180,000
Dubuque	In the city of Dubuque, On Northwest Arterial N, , from US	3/15/2022	Federal Aid					
	20 N 5.15 miles to IA 3 S28 T89 R02E		Regional	\$4,431,420				\$4,431,420
	Pave, Outside Services Engineering		Swap	\$4,431,420				\$4,431,420

Illinois Projects

					D	ubuque Metropo	litian Area Transportation Stud	y (FY 2022-2025 Tr	ansportatio	on Improv	ement Prog	gram)	·								Final July 0	9, 2021		
		FFY 2022 (Oc	tober 1, 2021 to	September 30, 20	22)		ILLINOIS									Prog	rammed Amour	d Amounts in 1,000						
NO	STATE ID	ТҮРЕ	SPONSOR	COUNTY	ROUTE	PROJECT NO	LOCATION	TYPE WORK	то	TAL	FA		STATE	TOTAL	FA	STATE	TOTAL	FA	STATE	TOTAL	FA	STATE	GRAND TOTAL	Notes
2	2.07460.1222	HGID	и рот	D: . : . 2		ED 21 02	Division in Main	9.64	20	1.700.000	2022		2022	2023	2023	2023	2024	2024	2024	2025	2025	2025	1 700 000	
3	2-97460-1223	HSIP	ILDOT	District 2	Various			Safety	\$	1,709,000	\$ 1,5	538,000	171,000									\$	1,709,000	
4	2-20432-0100	HSIP/NHPP	ILDOT	JoDaviess	US 20	ED-22-01	US 20 (EB): 0.1 mi W to Frentress Lake Rd & 0.2 mi W to 0.6 mi E of Barge Terminal Rd & US 20 (WB): 0.4 mi W to 0.1 mi E of Barge Terminal Rd		\$	5,000,000		0,000 / \$,600,000	\$ 700,000									\$	5,000,000	
5	2-97460-1224	Safety	ILDOT	District 2	Various	ED-22-02	Districtwide HSIP	Safety	\$	27,000	\$	24,000	\$ 3,000									\$	27,000	Districtwide amount split to several specific projects; this represents unprogrammed about for FY2022
6	2-52000-0000	HSIP	ILDOT	District 2	Various	ED-22-03	Districtwide HSIP	Safety	\$	1,142,000	\$ 1,0	028,000	\$ 114,000									\$		Installation of warning signs on interchange ramp curves along various routes districtwide
7	2-20345-0000	HSIP	ILDOT	District 2	US 20	ED 22 04	6th St to 0.1 mi w of Camillus Dr in East Dubuque	Road Diet & Resurfacing	\$	1,974,000	\$ 1,7	777,000	197,000									\$	1,974,000	
8	2-97460-1225	Safety	ILDOT	District 2	Various	ED-23-01	Districtwide HSIP	Safety						\$ 3,613,000	\$ 3,251,000	\$ 362,000						\$	3,613,000	
9	2-97460-1226	Safety	ILDOT	District 2	Various	ED-24-01	Districtwide HSIP	Safety									\$ 4,182,000	\$ 3,764,000	\$ 418,000			\$	4,182,000	
10	2-97460-1227	Safety	ILDOT	District 2	Various	ED-25-01	Districtwide HSIP	Safety												\$ 4,182,000	\$ 3,764,000	\$ 418,000 \$	4,182,000	

Wisconsin Projects

	Dubuque Metropolitian Area Transportation Study (FY 2022-2025 Transportation Improvement Program)																		
	FFY 2022 (October 1, 2021 to September 30, 2022)					WISCONSIN				Programmed Amounts in 1,0									
N	O STATE ID	ТУРЕ	SPONSOR	COUNTY	CITY	PROJECT NO	LOCATION	TYPE WORK	TOTAL	FA	STATE	LOCAL/ RGNL	TOTAL	FA	STATE	LOCAL/ RGNL	TOTAL	FA	STATE
	1 1022-08-80	State Funds	WIDOT	Grant	Jamestown Township	206-22-100	Various Highways: Grant County (Approach Slab Repairs B-0060, 0097, 0098, 0099, 0123, 0124, 0615)	Pavement Replacement	2022 \$ 100	\$ -	2022 \$ 100	\$ -	\$ -	2023 \$ -	\$ -	\$ -	2024 \$ -	Φ.	\$ -
	2 5609-00-00 & 70	STBG	Grant County	Grant	Jamestown Township	206-22-101	CTH H: Kieler – Cuba City (Elm Street to STH 80)	Recondition	\$ 16	\$ -	\$ -	\$ 16	\$ 5,134	\$ 4,106		\$ 1,028		\$ -	\$ -

DMATS IOWA FY2022-2025 PROJECT LOCATION MAP TPMS NUMBERS ON MAP CORRESPOND DU ANG 10: 38279 WITH TPMS NUMBERS OR LINE NUMBERS ON SPREADSHEET ID: 48403 The preparation of this map was financed in part through federal funds provided by the U.S. Department of Transportation, Federal Highway Administration, Q'L wy Lake DERBY GRANGE ID: 40123 ID: 48705 ID: 39422 ID: 48381 37930 ID: 38301 ID: 36994 OLD HWY RD ID: 33894 OAKLAND FARMS RD ID: 48706

DMATS ILLINOIS/WISCONSIN FY2022-2025 PROJECT LOCATION M	AI

DMATS Transportation Improvement Program (7	TIP) Transit Projects for FFY 2022 -
2023	

Fund	Sponsor	Transit # Expense ClassProject Type	Desc / Add Ons / Addnl Info		FY22	FY23	FY24	FY25
5007		0500	FOOT ETA E	T-4-1	0.505.504			
5307	Dubuque	6523	5307 FTA Formula Funding	Total	2,585,504			
		Operations		FA	1,292,752			
		Other		SA				
5310	Dubuque	6524	5310 Preventative Maintenance	Total	76,746			
	·	Operations		FA	61,397			
		Other		SA				
STA	Dubuque	6525	STA Operating Funding	Total	655,308			
		Operations	ons	FA				
		Other		SA	327,654			

DMATS PUBLIC PARTICIPATION PROGRAM

Annual Transportation Improvement Program

DMATS, in cooperation with the States of Iowa, Illinois, and Wisconsin and Jule transit, is required to develop a transportation improvement program for the Dubuque Metropolitan Area. DMATS, is further required to provide citizens, affected public agencies, representatives of transportation agency employees, other affected employee representatives, private providers of transportation, and other interested parties with a reasonable opportunity to comment on the proposed program during the process.

The TIP is to have a listing of projects that are scheduled to be carried out within a 4-year period of when they were initially adopted into the DMATS TIP. The TIP will include a financial explanation of the improvement projects that detail how the project will be implemented as well as an indication of what public and private resources can be expected to be made available to complete the transportation improvement.

Before the DMATS Policy Committee can approve any transportation improvement, it will provide citizens, affected public agencies, and representatives of transportation agency employees, private providers of transportation, and other interested parties with reasonable notice of an opportunity to comment on the proposed improvement.

The TIP Process will include the following steps:

- DMATS staff will distribute project applications in January to the membership organizations in the DMATS area.
- DMATS staff will collect applications from the members in February and begin developing TIP following DMATS policies, rules and regulations adopted by FHWA in selecting TIP projects.
- After the draft TIP is finished, it will be released for a 30-day public review process in April. DMATS staff will inform the public of the draft TIP's availability by sending notice

- to the organizations on the DMATS public participation process list and by publishing legal notices in local newspapers and ECIA website. Theses notices will be posted and published 4-20 days before the scheduled meeting.
- DMATS staff will present an update on the draft TIP annually to city councils and the Dubuque County Board of supervisors within the metro area and seek their input.
- The public hearing meeting will be held with the DMATS Policy Board meeting and the meeting will be opened for public input during the process.
- After the final TIP is finished, it will be released for a 30-day public review process in June. DMATS staff will inform the public of the final TIP's availability by sending notice to the organizations on the DMATS public participation process list and by publishing legal notices in local newspapers and ECIA website. Theses notices will be posted and published 4-20 days before the scheduled meeting.
- The public hearing meeting will be held with the DMATS Policy Board meeting and the meeting will be opened for public input during the process.
- A public hearing is set for 12:00 PM on June 10, 2021 at East Central Intergovernmental Association (ECIA), 7600 Commerce Park, Dubuque, Iowa. Its purpose is to receive comments on the FY 2021-2024 Transportation Improvement Program (TIP) for the DMATS Area and to satisfy the Program of Projects (POP) public participation requirements of FTA and FHWA. Comments will be accepted through June 11, 2020. TIP information is available by contacting Chandra Ravada at (563)556- 4166. Persons requiring special material or presentation format should contact Mr. Ravada on or before June 10, 2021.

Accommodation:

Meetings, public hearings, and ECIA formal events are held in facilities that are accessible by persons with disabilities. Public notices of ECIA meetings and events include a notice of location for public. Individuals with disabilities will be provided with accommodations to attend the meetings on request with a minimum of one-week notice. Individuals requiring special material or presentation formats will be asked to contact the staff at least one week before the meeting.

Revising/Amending an Approved TIP

Revising the TIP

Revisions are defined as changes to a TIP that occur between scheduled periodic updates. There are two types of changes that occur under the umbrella of revision. The first is a major revision or "Amendment". The second is a minor revision or "Administrative Modification".

Amendment

An amendment is a revision to a TIP that involves a major change to a project included in the TIP. This includes an addition or deletion of a project or a major change in project cost, project/project phase initiation dates, or a major change in design concept or scope (e.g. changing project termini or the number of through lanes). *Changes to projects that are included only for illustrative purposes do not require an amendment*. An amendment is a revision that requires public review and comment, redemonstration of fiscal constraint, or a conformity determination. Changes that affect fiscal constraint must take place by amendment of the TIP.

The TIP Amendment Process will include the following steps:

- DMATS staff will collect the amendment information from the members requesting.
- DMATS staff will inform the public of the amended TIP's availability by sending notice
 to the organizations on the DMATS public participation process list and by publishing legal
 notices in local newspapers and ECIA website. Theses notices will be posted and published
 4-20 days before the scheduled meeting.
- The public hearing meeting will be held with the DMATS Policy Board meeting and the meeting will be opened for public input during the process.
- The Iowa, Illinois and Wisconsin DOTs and FHWA staff will be provided with updated TIP with amendments once approved by DMATS Policy and Technical Advisory Boards.

Administrative Modification

A minor revision to a TIP is an administrative modification. It includes minor changes to project/project phase costs, minor changes to funding sources of previously included projects, and minor changes to project/project phase initiation dates. An administrative modification is a revision that does not require public review and comment or redemonstration of fiscal constraint.

Amendment vs. Administrative Modification

There are four main components that can be used to determine whether a project change constitutes an amendment or an administrative modification. They include the following:

- **Project costs**-Determination will be made based on the percentage change or dollar amount of change in federal aid. Projects in which the federal aid has been changed by more than 30% or total federal aid increases by \$2.0 million or more will require an amendment. Anything less can be processed with an administrative modification.
- Schedule changes-Changes in schedules to projects which are included in the first four years of the TIP/STIP will be considered administrative modifications. Projects which are added or deleted from the TIP/STIP will be processed as amendments.
- **Funding sources**-Additional federal funding sources to a project will require an amendment. Changes to funding from one source to another will require an administrative modification.
- Scope changes-All Scope changes require an amendment

Swap Project Revision Process

The DMATS will make no distinction between amendments and administrative modifications for projects using swapped Primary Road Funds. Swap projects are subject to DMATS project revision processes and all applicable state public meeting requirements.

Redemonstration of Fiscal Constraint

The Iowa DOT is required to ensure that that federal aid funds programmed in the STIP are fiscally constrained not only at the time of approval but also throughout the fiscal year. As part of the draft STIP process the DOT adjusts its federal aid participation to utilize all remaining federal funds after local project sponsors have programmed their federal aid projects. Based on this approach, at the time of approval by FHWA and FTA, no additional federal aid funds are available to be added to the STIP and maintain fiscal constraint of the document.

In order to maintain fiscal constraint of the STIP document any revision to a federal aid project in the STIP that adds a new federal aid project or increases a project's STIP limit will require that a corresponding change be made to another programming entry to ensure that the STIP remains fiscally constrained. The federal aid funds moved to make way for the additional programmed federal aid need to be of the same federal aid program type. For example, if additional STBG funds are going to be added to a project the corresponding reduction in federal aid on another project must be STBG funds. This requirement pertains to both administrative modifications and amendments to the STIP and therefore also applies when moving projects up from the out years of the STIP. To facilitate the STIP approval process a programming note should be added to both TPMS entries noting the TPMS number of the other project.

The requirement to ensure fiscal constraint does not apply to accomplishment year projects that have been already programmed at their full federal aid participation rate (typically 80 percent) and whose programming entry is being adjusted based on an updated cost estimate. That would include all projects that have been programmed with an 80/20 or 90/10 split. For those projects, we anticipate that any increases in cost estimates will be balanced out by projects whose authorized federal aid is less than what was programmed.

PERFORMANCE BASED PLANNING

With the passing of the Moving Ahead for Progress in the 21st Century (MAP-21) transportation bill, and continuing in the FAST-Act, states and MPOs are required to use performance based transportation planning practices. MPO TIPs will be required to document compliance with each of the performance-based planning categories. Those categories include:

- Safety (PM I)
- Pavement and Bridge (PM II)
- System and Freight Reliability (PM III)
- Transit

Safety (PM I)

Compliance with safety performance-based planning requirements begins May 27, 2018 for MPOs and should be updated annually. To satisfy the safety performance measure MPOs can choose to support the DOT safety targets or MPOs can set their own unique targets. For MPOs supporting the DOT safety targets the following language should be incorporated.

Rather than setting its own safety targets, DMATS area has chosen to support the Iowa DOT, Illinois DOT and Wisconsin DOTs safety targets. The Iowa DOT targets are based on the Iowa Highway Safety Improvement Program Annual Report. The DMATS supports those targets by reviewing and programming all Highway Safety Improvement Program (HSIP) projects within the DMATS boundary that are included in the DOTs Transportation Improvement Program. Safety Targets from Iowa, Illinois and Wisconsin DOTs are listed below. Resolutions of State Safety Targets are attached in Appendix C.

Iowa Department of Transportation HSIP Targets

Five-Year	r Rolling A	verages			
		~ .	Non-motorized		Serious injuries
Year	Fatalities	Serious injuries	injuries and fatalities	Fatalities per hundred million VMT	per hundred million VMT
2008-12	379.6	1,646.10	Data not available	1.211	5.25

2009-13	360.6	1,586.80	136.8	1.146	5.04
2010-14	350.8	1,565.60	134.6	1.108	4.942
2011-15	336.8	1,530.80	134	1.054	4.788
2012-16	345.2	1,532.60	133.4	1.066	4.741
2013-17	338.4	1,500.20	131	1.131	4.578
2014-18	338.8	1,453.60	130.6	1.021	4.382
2015-19	342	1,420.00	132.6	1.019	4.23
Forecast	75% predic	tion interv	al value		
2016-20	350	1,410.40	132.2	1.033	4.162
2017-21	336.8	1,370.80	131	0.983	4.002
targets	<i>33</i> 0.8	1,370.80	131	0.983	4.002

Illinois Department of Transportation HSIP Targets

Performance Measures	2% Reduction Annually as Compared to 2015-2019 Baseline			
	2020	2021		
Number of Fatalities	1,020.4	1,000.0		
Fatality Rate*	0.95	0.93		
Number of Serious Injuries	11,792.2	11,556.4		
Serious Injury Rate*	11.01	10.79		
Non-Motorized Fatalities and Serious Injuries	1,548.6	1,517.6		

^{*}Rates are per 100 million vehicle miles traveled (VMT)

Wisconsin Department of Transportation HSIP Targets

Measure	2015 - 2019 Baseline Averages ¹	2021 Safety Targets ¹
Number of Fatalities	587.8	576.0
Number of Serious Injuries	3050.4	2897.9
Rate of Fatalities per 100 million VMT	0.908	0.890
Rate of Serious Injury per 100 million VMT	4.718	4.482
Number of Non-Motorized Fatalities and Serious Injuries	368.6	350.2

¹Final 2019 FARS data was not available at the time of HSIP target submittal. The historical difference between state fatality data and FARS data was used to adjust 2019 state fatalities data in calculating the fatalities baselines and targets.

Any Iowa DOT sponsored HSIP projects within the MPO area were selected based on the strategies included in the Strategic Highway Safety Plan and safety performance measures and were approved by the Iowa Transportation Commission. The Iowa DOT conferred with numerous stakeholder groups, including DMATS, as part of its target setting process. Working in partnership with local agencies, Iowa DOT safety investments were identified and programmed which will construct effective countermeasures to reduce traffic fatalities and serious injuries. The Iowa DOT projects chosen for HSIP investment are based on crash history, roadway characteristics, and the existence of infrastructure countermeasure that can address the types of crashes present. The Iowa DOT continues to utilize a systemic safety improvement process rather than relying on "hot spot" safety improvements.

Pavement and Bridge (PM II)

Compliance with the PM II performance based planning requirements begins on May 20th, 2019 for MPOs and needs to be updated every two years. To satisfy the PM II performance measure MPOs can choose to support the DOT PM II targets or MPOs can set their own unique targets. For MPOs supporting the DOT PM II targets the following language should be incorporated.

Rather than setting its own pavement and bridge targets, DMATS has chosen to support the Iowa DOT, Illinois DOT and Wisconsin DOTs pavement and bridge targets as submitted in the most recent baseline period performance report. The MPO supports those targets by reviewing and programming all Interstate and National Highway System projects within the MPO boundary that are included in the DOTs Transportation Improvement Program. Pavement and Bridge Targets from Iowa, Illinois and Wisconsin DOTs are listed below. Resolutions of Pavement and Bridge Targets are attached in Appendix C.

Iowa Department of Transportation NHS Pavement Condition Targets

Measure	Baseline (2017)	4-Year Target (2022)
Non-Interstate NHS – Percentage pavements in "Good" condition	49.06%	46.9%
Non-Interstate NHS – Percentage pavements in "Poor" condition	14.22%	14.5%

Iowa Department of Transportation NHS Bridge Condition Targets

Measure	Baseline (2017)	4-Year Target (2022)
Percentage of NHS bridges by deck area in "Good" condition	46.8%	44.6%
Percentage of NHS bridges by deck area in "poor" condition	2.6%	3.2%

Illinois Department of Transportation NHS Pavement Condition Targets

Measure	Baseline (2017)	2-Year Target (2019)	4-Year Target (2021)
Interstate – Percentage pavements in "Good" condition	65.96%	65%	65%
Interstate – Percentage pavements in "Poor" condition	0.27%	<5%	<5%
Non-Interstate NHS – Percentage pavements in "Good" condition	27.71%	27%	27%
Non-Interstate NHS – Percentage pavements in "Poor" condition	4.94%	6%	6%

Illinois Department of Transportation NHS Bridge Condition Targets

Measure	Baseline (2017)	2-Year Target (2019)	4-Year Target (2021)
Percentage of NHS bridges by deck area in "Good" condition	29.4%	28%	27%
Percentage of NHS bridges by deck area in "poor" condition	11.6%	13%	14%

Illinois Summary of Performance Measures and Targets					
Performance Measure	Baseline	2-Year Condition/ Performance	2-Year Targets	4-Year Target	4-Year Target Adjustment
Percentage of Pavements of the Non-Interstate NHS in Good Condition	37.6%	39.1%			
Percentage of Pavements of the Non-Interstate NHS in Good Condition (Full Distress + IRI)		24.3%	27.0%	27.0%	21.0%

Percentage of Pavements					
of the Non-Interstate NHS	19.4%	19.4%			
in Poor Condition					
Percentage of Pavements					
of the Non-Interstate NHS		8.6%	6.0%	6 O0/	9.0%
in Poor Condition (Full		0.0%	0.0%	6.0%	9.0%
Distress + IRI)					

Wisconsin Department of Transportation NHS Pavement Condition Targets

Measure	2-Year Target (2019)	4-Year Target (2021)
Interstate – Percentage pavements in "Good" condition	NA	≥ 45%
Interstate – Percentage pavements in "Poor" condition	NA	≤ 5%
Non-Interstate NHS – Percentage pavements in "Good" condition	≥ 20%	≥ 20%
Non-Interstate NHS – Percentage pavements in "Poor" condition	<u><</u> 12%	≤12%

Wisconsin Department of Transportation NHS Bridge Condition Targets

Measure	2-Year Target (2019)	4-Year Target (2021)
Percentage of NHS bridges by deck area in "Good" condition	≥ 50%	≥ 50%
Percentage of NHS bridges by deck area in "poor" condition	≤ 3%	≤ 3%

Any Iowa DOT sponsored pavement and bridge projects within the MPO area were determined in alignment with the Iowa Transportation Asset Management Plan (TAMP) and the pavement and bridge performance measures. The TAMP connects Iowa in Motion 2045 and system/modal plans to Iowa DOT's Five-Year Program and the STIP. Iowa in Motion 2045 defines a vision for the transportation system over the next 20 years, while the Five-Year Program and STIP identify specific investments over the next four to five years. The TAMP has a 10-year planning horizon and helps ensure that investments in the Five-Year Program and STIP are consistent with Iowa DOT's longer-term vision. Starting in 2019, the TAMP will also integrate the pavement and bridge performance targets.

The Iowa DOT conferred with numerous stakeholder groups, including DMATS and local owners of NHS assets, as part of its target setting process. The methodology used to set targets used current and historical data on condition and funding to forecast future condition. Asset management focuses on performing the right treatment at the right time to optimize investments and outcomes. Management systems are utilized to predict bridge and pavement needs and help determine the amount of funding needed for stewardship of the system. The TAMP discusses the major investment categories that the Commission allocates funding through. Once the Commission approves the funding for these categories, Iowa DOT recommends the allocation of the funds to specific projects using the processes described in the TAMP. Pavement and bridge projects are programmed to help meet the desired program outcomes documented in the TAMP.

System Performance and Freight (PM III)

Compliance with the PM III performance-based planning requirements begins on May 20th,2019 for MPOs and need to be updated every two years. To satisfy the PM III performance measure MPOs can choose to support the DOT PM III targets or MPOs can set their own unique targets. For MPOs supporting the DOT PM III targets the following language should be incorporated.

Rather than setting its own system and freight reliability targets, DMATS has chosen to support the Iowa DOT, Illinois DOT and Wisconsin DOTs system and freight reliability targets as submitted in the most recent baseline period performance report. The MPO supports those targets by reviewing and programming all Interstate and National Highway System projects within the MPO boundary that are included in the DOTs Transportation Improvement Program. System Performance and Freight Targets from Iowa, Illinois and Wisconsin DOTs are listed below. Resolutions of System Performance and Freight Targets are attached in Appendix C.

Iowa Department of Transportation NHS System Performance Target

Performance measure	2017 Baseline	2-year target	2-year performance	Original 4-year target	Adjusted 4-year target
Person-miles traveled on the Interstate that are reliable	100.0%	99.5%	99.3%	99.5%	98.5%
Truck Travel Time Reliability (TTTR) Index	1.12	1.14	1.19	1.14	1.21

Illinois Department of Transportation NHS Freight Performance Targets

Measure	2017 Results	2-Year Target (2019)	4-Year Target (2021)
Travel Reliability			
Percentage of person-miles traveled that are reliable on the Interstate	80.8%	79%	77%
2) Percentage of person-miles traveled that are reliable on the Non-Interstate NHS	87.3%	83.3%	83.3%
Freight Reliability			
Truck Travel Time Reliability Index on the Interstate	1.3	1.34	1.37

Illinois Summary of Performance Measures and Targets								
Performance Measure	Baseline	2-Year Condition/ Performance	2-Year Targets	4-Year Target	4-Year Target Adjustment			
Percent of the Person- Miles Traveled on the Interstate That Are Reliable	80.8%	79.3%	79.0%	77.0%				
Percent of the Person- Miles Traveled on the Non-Interstate NHS That Are Reliable		89.6%		83.3%				
Truck Travel Time Reliability (TTTR) Index	1.30	1.33	1.34	1.37				

Wisconsin Department of Transportation NHS Freight Performance Targets

Measure	2017 Results	2-Year Target (2019)	4-Year Target (2021)	
Travel Reliability				
Percentage of person-miles traveled that are reliable on the Interstate	97.9%	94.0%	90.0%	
2) Percentage of person-miles traveled that are reliable on the Non-Interstate NHS	93.9%	NA	86.0%	
Freight Reliability				
3) Truck Travel Time Reliability Index on the Interstate	1.16	1.40	1.60	

The Iowa DOT conferred with numerous stakeholder groups, including DMATS, as part of its target setting process. Variability within the existing travel time dataset was used to forecast future condition. Projects focused on improving pavement and bridge condition also often help improve system reliability and freight movement. Additional projects focused specifically on improving these areas of system performance are developed in alignment with the target-setting process for related performance measures, and the freight improvement strategies and freight investment plan included in the State Freight Plan. This plan includes a detailed analysis and prioritization of freight bottlenecks, which are locations that should be considered for further study and possibly for future improvements. The process also involved extensive input from State, MPO, RPA, and industry representatives. State projects identified in the freight investment plan and programmed in the STIP were highly-ranked freight bottlenecks.

Transit

Compliance with transit asset management performance-based planning requirements begins on October 1, 2018 and need to be updated every two years. To comply with the transit asset management performance measures, DMATS chooses to support the targets set by Jule Transit. The transit performance measures and targets developed by Jule transit for state of good repair as identified below.

Asset Category/Class	Count	Avg Age	Avg Mileage	Avg TERM Condition	Avg Value	ULB	% At or Past ULB	Annual ULB Target
Revenue Vehicles	34	8.3	163,285	N/A	\$156,923.88		88.24%	35%
MB - Mini-bus	13	8.5	170,805	N/A	\$99,378.82	4	100.00%	35%
MD - Medium Duty	12	9	234,716	N/A	\$176,977.00	7	100.00%	35%
HD - Heavy Duty	4	9	232,447	N/A	\$421,940.82	12	0.00%	35%
HD - Replacement for MD OOS	5	18	235,514	N/A	\$46,400.00	12	100.00%	35%
Equipment	5	3.6	11,383	N/A	\$24,498.80		0.00%	35%
Non Revenue/Service Automobile	3	5.0	18,971	N/A	\$31,048.67	7	0.00%	35%
Floor Sweeper	1	0.0	0	N/A	\$13,205.00	10	0.00%	35%
Riding Lawnmower	1	3.0	0	N/A	\$16,143.00	10	0.00%	35%
Facilities	2	1.5	N/A	5.0	\$11,000,000.00		N/A	N/A
Intermodal Facility	1	3.0	N/A	5.0	\$15,700,000.00	N/A	N/A	N/A
Operations & Training Center	1	0.0	N/A	5.0	\$6,300,000.00	N/A	N/A	N/A

Source: Jule Transit

IADOT the language listed below to ensure TIPs are compliant with transit asset management requirements.

"Public transit capital projects included in the STIP align with the transit asset management (TAM) planning and target setting processes undertaken by the Iowa DOT, transit agencies, and MPOs. The Iowa DOT establishes a group TAM plan and group targets for all small urban and rural providers while large urban providers establish their own TAM plans and targets. Investments are made in alignment with TAM plans with the intent of keeping the state's public transit vehicles and facilities in a state of good repair and meeting transit asset management targets. The Iowa DOT allocates funding for transit rollingstock in accordance with the Public Transit Management System process. In addition, the Iowa DOT awards public transit infrastructure grants in accordance with the project priorities established in Iowa Code chapter 924. Additional state and federal funding sources that can be used by transit agencies for vehicle and facility improvements are outlined in the funding chapter of the Transit Manager's Handbook. Individual transit agencies determine the use of these sources for capital and operating expenses based on their local needs."

In addition, DMATS will provide a discussion of the process(es) used by Jule Transit for prioritizing facility and capital projects.

Transit Safety - Compliance with transit safety performance based planning requirements begins on July 20, 2021. To comply with the transit safety performance measures MPOs can choose to support the targets set by their local large urban transit provider(s) or set their own unique targets. MPOs should include the following language to ensure TIPs are compliant with transit safety requirements. MPOs are asked to include this language in their FFY 2022-2025 TIPs even if the TIP is approved before July 20, 2021. Public transit projects included in the STIP align with the transit safety planning and target setting processes undertaken by the transit agencies and MPOs. While the Iowa DOT provided assistance with the development of initial Public Transportation Agency Safety

Plans (PTASPs), each large urban transit provider is responsible for implementing its PTASP, which includes transit safety targets. Investments are made in alignment with PTASPs with the intent of keeping the state's public transit operations, vehicles, and facilities safe and meeting transit safety targets. State and federal funding sources that can be used by transit agencies for operations, vehicles, and facility improvements are outlined in the funding chapter of the Transit Manager's Handbook. Individual transit agencies determine the use of these sources for capital and operating expenses based on their local needs.

Approval of the FFY 2022–2025

DMATS Transportation Improvement Program

WHEREAS, the Dubuque Urbanized Area has been established by the U.S. Department of

Commerce, Bureau of the Census, to have a population in excess of 50,000, and the East Central

Intergovernmental Association has been officially designated as the Metropolitan Planning

Organization for the Dubuque area by the Tri-State's Governors, and has delegated this function

to DMATS; and

WHEREAS, in accordance with Fixing America's Surface Transportation Act (FAST Act), the

MPO has an adopted long-range transportation plan which: 1) identifies transportation facilities

that function as an integrated transportation system; 2) includes a financial plan; 3) assesses capital

investment and other measures necessary to preserve the existing transportation system; and 4)

indicates appropriate transportation enhancement activities; and

WHEREAS, the FY 2022-2025 Final Transportation Improvement Program has been reviewed

and concurred with by the MPO Policy Board, the Departments of Transportation of the states of

Iowa, Illinois and Wisconsin, the FHWA and the FTA.

NOW, THEREFORE, BE IT RESOLVED that the DMATS Policy Board of the East Central

Intergovernmental Association approves the FY2022 – 2025 Final Transportation Improvement

Program.

Adopted this 13th day of January 2022.

Attest:

Brad Cavanagh, DMATS

Chairperson

Kelley Deutmeyer, ECIA

Kelleg H. Dentmeyen

Executive Director

METROPOLITIAN PLANNING ORGINIZATION SELF-CERTIFICATION

In accordance with 23 CFR 450.334, the <u>Dubuque Metropolitan Area Transportation study</u> hereby certifies that the metropolitan transportation planning process is addressing major issues facing the metropolitan planning area and is being conducted in accordance with all applicable requirements of:

- 1) Title 23 USC 134 & 135, 49 U.S.C. 5303 and 5304, and this part;
- 2) Title VI of the Civil Rights Act of 1964, as amended (42 U.S.C. 2000d-1) and 49 CFR part 21;
- 3) 49 U.S.C. 5332, prohibiting discrimination on the basis of race, color, creed, national origin, sex, or age in employment or business opportunity;
- 4) Section 1101(b) of the MAP-21 (Pub. L 109-59 and 49 CFR part 26 regarding the involvement of disadvantaged business enterprises in USDOT funded projects;
- 5) 23 CFR part 230, regarding implementation of an equal opportunity program on Federal and Federal-aid highway construction contracts;
- 6) The provisions of the Americans with Disabilities Act of 1990 (42 U.S.C. 12101 et seq.) and 49 CFR parts 27, 37, and 38;
- 7) The Older Americans Act, as amended (42 U.S.C. 6101) prohibiting discrimination on the basis of age in programs or activities receiving Federal financial assistance;
- 8) Section 324 of title 23 U.S.C., regarding the prohibition of discrimination based on gender;

- 9) Section 504 of the Rehabilitation Act of 1973 (29 U.S.C. 794) and 49 CFR part 27 regarding discrimination against individuals with disabilities.
- 10) Sections 174 and 176(c) & (d) of the Clean Air Act do not apply because DMATS is not nonattainment or maintenance area.

Other stipulations of 23 CFR 450.216 addressed during development of the STIP are:

- 1) Adherence to requirements for public involvement;
- 2) Inclusion of projects only if consistent with state and local long-range plans;
- 3) Inclusion of federal aid projects and all regionally significant transportation projects requiring FHWA or FTA consideration during the four-year program period;
- 4) Inclusion of tables showing the TIP is fiscally constrained by year; and
- 5) Advisement to recipients of FTA funding that feasibility studies are required for facility projects.

Dubuque Metropolitan Area Transportation Study

Kelley H. Dentmeyen

Signature

Executive Director_

Title

07/0<u>8/2021</u>

Date

Appendix A

DMATS Surface Transportation Program Project Scoring Criteria

The proposed roadway projects in this plan have a total cost of over \$231 million. This substantially exceeds the federal fund budget that is available to the MPO. Under FAST Act, DMATS is required to produce financially constrained transportation plans. This means that the MPO must identify its priorities for the expenditure of federal funds that it can reasonably be expected to have access to in the 30-year plan time frame. The prioritization process divides the projects into real projects and illustrative projects. DMATS Policy Board views the real projects as highest priority and has made a commitment of federal funds. Illustrative projects are those that are necessary to meet the transportation needs of the area in the future, but no funding sources have been identified.

DMATS staff has created a project ranking process that includes seven categories. Each category has a possible point total. The total number of points a project can be awarded is 1,000. Points are awarded in the Safety, Air Quality, Economic Impact II, and System Preservation categories based on numeric values obtained from data analysis. Economic Impact I, Accessibility and Mobility, Local and Regional Impact, and Compete Street categories are subjective. TAC members recommend rankings in the subjective categories based on the project's merits. DMATS

staff will provide TAC members with project information and data

Table 9.1

Safety So

Safety (200)

The safety analysis is a benefit cost ratio that compares the total cost of the project to the safety benefits created by the project. Points for safety are awarded based on a numerical formula that monetizes the benefits that result from the implementation of the project, and divides the benefits by the total project cost.

Safety Scoring Criteria			
Benefit - Cost	Points		
Ratio			
<1.00	0		
1.00-1.10	25		
1.10-1.20	50		
1.20-1.30	75		
1.30-1.60	100		
1.60-2.00	125		
2.00-2.20	150		
2.20-2.40	175		
2.40+	200		

Data sets required to run the analysis include total lifetime project cost,

crash reduction factor, traffic volume, fatalities, major injuries, minor injuries, and property damage. Points are awarded based on the safety scoring criteria. See Table 9.1.

Economic Impact

The economic analysis is designed to measure the local and regional economic impact of the proposed project. The economic impact component of the ranking process comes in two parts, each worth 100 points. The first component is intended to measure the long term impacts of the project. The second component measures the short term economic impact generated by design and construction of the project.

Economic Impact I (100)

TAC members will award points based on the project's long term impacts on the regional economy. Staff will provide project data for reference during the scoring process. Points are awarded based on the Economic Impact I Scoring Criteria. See Table 9.2.

Table 9.2

	· -		
Econo	Economic Impact I Scoring Criteria		
Q1	20 Points - Project promotes general economic development.		
Q2	20 Points - Project specifically enhances or improves tourism.		
Q3	20 Points - Project specifically improves or enhances movement of freight and services.		
Q4	20 Points - Project improves or enhances movement of workers.		
Q5	20 Points - Project improves access to jobs and business opportunities.		

Economic Impact II (100)

The Economic Impact II analysis will be performed using an input output (I\O) model. The I\O model is an accounting of transactions among industries, governments, households, imports, and exports in the DMATS area. The I\O model helps study the linkages between industries and institutions in the area. Knowledge of these linkages allows the modeler to calculate the direct, indirect, and induced economic

Table 9.3

Economic Impact II Sc Criteria	coring
Number of Jobs Cre-	Points
ated	
> 300	100
201 to 300	75
101 to 200	50
< 100	25

impact of a project on the region. For this ranking process, the I/O analysis will provide information on the short term economic impact on the construction sector; i.e. job creation and increases in output in construction, and in construction related industrial sectors. Points will be awarded based on the total number of jobs created by each project. The chart illustrates how the

100 points are awarded to each project. Points are awarded based on the Economic Impact II Scoring Criteria. See Table 9.3.

System Preservation (120)

Points for system preservation are awarded based on current surface type, current pavement condition, current AADT, and future AADT. The information for each of the previously mentioned categories is plugged into a formula and the point value is determined by where the formula solution fits into the points range. Below is an example of how the system preservation formula may be applied to a proposed project:

1) Surface Type: Portland Concrete 1

2) Facility Condition: 2

3) Existing AADT: 5,800

4) 10-year projected AADT: 6,400

Formula 1: [(Existing AADT + 10 Year AADT)/1000/2]

Formula 2: [(Formula 1 Answer/2)*(Surface Type)*(Facility Condition)]

Formula 1: [(5,800 + 6,400)/1,000/2] = 6.1

Formula 2: [(6.1/2)*(1)*(2)] = 6.1 = Project awarded 52 Points as shown Table 9.4.

Table 9.4 System Preservation Scoring Criteria

Range	Pts	Range	Pts	Range	Pts		Range	Pts	Range	Pts
<.2	2	20.00-22.00	26	38.00-40.00	48		58.00-60.00	72	78.00-80.00	96
2.00-4.00	4	22.00-24.00	28	40.00-42.00	50		60.00-62.00	74	80.00-82.00	98
4.00-6.00	7	24.00-26.00	31	42.00-44.00	52		62.00-64.00	76	82.00-84.00	100
6.00-8.00	9	26.00-28.00	33	44.00-46.00	55		64.00-66.00	79	84.00-86.00	103
8.00-10.00	12	28.00-30.00	36	46.00-48.00	57		66.00-68.00	81	86.00-88.00	105
10.00-12.00	14	30.00-32.00	38	48.00-50.00	60		68.00-70.00	84	88.00-90.00	108
12.00-14.00	16	32.00-34.00	40	50.00-52.00	62		70.00-72.00	86	90.00-92.00	110
14.00-16.00	19	34.00-36.00	43	52.00-54.00	64		72.00-74.00	88	92.00-94.00	112
16.00-18.00	21	36.00-38.00	45	54.00-56.00	67		74.00-76.00	91	94.00-96.00	115
18.00-20.00	24	38.00-40.00	48	56.00-58.00	69		76.00-78.00	93	96.00-98.00	117
						-			00	100

Local and Regional Impact (120)

The local and regional impact component will evaluate consistency with local planning documents, impacts on the local and regional transportation system, and the number of project sponsors (local governments) involved. Adopted planning document include a long range transportation plan, comprehensive plan, capital improvements plan, or any other local, regional, or state planning document. See Table 9.5.

Table 9.5

Local an	Local and Regional Scoring Criteria		
Q1	40 Points - Project will contribute to the local AND regional transportation system.		
Q2	40 Points - Proposed project involves more than one jurisdiction.		
Q3	40 Points - Project improves access to other transportation facilities including air, water, rail,		
	multimodal, etc.		

Accessibility and Mobility (120)

The Accessibility and Mobility component is designed to measure improvements in land use accessibility and mobility for users of the transportation system resulting from the project. Accessibility and mobility points are awarded based on estimated reductions in congestion resulting from the project.

Data required for the analysis: existing AADT, existing capacity, future AADT, and future capacity. The model calculates existing and future V/C ratios using the AADT and

Table 9.6

14010 7.0		
Accessibility and Mobility		
Scoring Criter	ria	
Percent	Points	
<-10%	0	
-10 to -20%	25	
-20 to -30%	50	
-30 to -40%	75	
-40 to -50%	100	
>-50+	120	

capacity data. The model then calculates the percent change in V/C ratio. Points are awarded based on the Accessibility and Mobility Scoring Criteria. See Table 9.6.

Complete Streets (120)

This component is designed to measure how the project addresses the concept of complete streets. The complete streets concept stresses the provision of safe access for motorists, pedestrians, bicyclists, and transit users. DMATS TAC members will award points based on the two questions listed below.

Table 9.7

	14010 717				
Complete Streets Scoring Criteria					
Q1	40 Points	Project improves connectivity to a road classified as arterial or higher?			
Q2	80 Points	Project integrates multiple modes of transportation including bike, pedestrian, transit, and auto?			

Air Quality (120)

Points for air quality are awarded based on results of an air quality analysis called "GlobeWarm." GlobeWarm provides a methodology for analyzing the environmental impact of a transportation project. Data on corridor length, number of lanes, traffic volume, and traffic speed are entered into GlobeWarm. Based on this information, GlobeWarm estimates the amount of green house gas (GHG) produced. Current corridor GHG emissions are compared with estimated GHG emissions after the improvements are made. The model estimates the percent change in GHG emissions resulting from the project. Points are awarded based on the Air Quality Scoring Criteria. See Table 9.8.

Table 9.8

Air Quality Scoring Criteria		
Range	Points	
< -5%	0	
-5 to -10 %	25	
-10 to -12 %	50	
-12 to -13 %	75	
-13 to -15 %	100	
> - 15%	120	

Appendix B

DMATS Transportation Alternative Program Project Scoring Criteria

DMATS Transportation Alternatives Program Structure

Eligible Activities

The following categories of activities are eligible for funding under the Statewide Transportation Alternatives Program:

- Transportation Alternatives as defined by 23 U.S.C. 101(a)(29),
- Infrastructure-related or non-infrastructure-related projects formerly eligible through the Safe Routes to School program under Section 1404(f) of the SAFETEA-LU, and
- Projects eligible through the Recreational Trails Program under Section 206 of Title 23.

Transportation Alternatives

Eligible projects must meet one or more of these eligibilities and must relate to surface transportation.

- Construction, planning, and design of on-road and off-road trail facilities for pedestrians, bicyclists, and other nonmotorized forms of transportation, including sidewalks, bicycle infrastructure, pedestrian and bicycle signals, traffic calming techniques, lighting and other safety-related infrastructure, and transportation projects to achieve compliance with the Americans with Disabilities Act of 1990.
- 2. Construction, planning, and design of infrastructure-related projects and systems that will provide safe routes for non-drivers, including children, older adults, and individuals with disabilities to access daily needs.
- 3. Conversion and use of abandoned railroad corridors for trails for pedestrians, bicyclists, or other nonmotorized transportation users.
- 4. Construction of turnouts, overlooks, and viewing areas.
- 5. Community improvement activities, which include but are not limited to:
 - a. Inventory, control, or removal of outdoor advertising.
 - b. Historic preservation and rehabilitation of historic transportation facilities.

- c. Vegetation management practices in transportation rights-of-way to improve roadway safety, prevent against invasive species, and provide erosion control.
- d. Archaeological activities relating to impacts from implementation of a transportation project eligible under this title.
- e. Streetscaping and corridor landscaping.
- 6. Any environmental mitigation activity, including pollution prevention and pollution abatement activities and mitigation to:
 - a. Address stormwater management, control, and water pollution prevention or abatement related to highway construction or due to highway runoff, including activities described in sections 133(b)(11), 328(a), and 329; or
 - b. Reduce vehicle-caused wildlife mortality or to restore and maintain connectivity among terrestrial or aquatic habitats.

Infrastructure-Related Safe Routes to School Projects

The planning, design, and construction of infrastructure-related projects that will substantially improve the ability of students to walk and bicycle to school, including:

- 1. Sidewalk improvements,
- 2. Traffic calming and speed reduction improvements,
- 3. Pedestrian and bicycle crossing improvements,
- 4. On-street bicycle facilities,
- 5. Off-street bicycle and pedestrian facilities,
- 6. Secure bicycle parking facilities, and
- 7. Traffic diversion improvements in the vicinity of schools. (section 1404(f)(1)(a))

Non-Infrastructure Related Safe Routes to School Projects

Activities to encourage walking and bicycling to school, including:

- 1. Public awareness campaigns and outreach to media and community leaders,
- 2. Traffic education and enforcement in the vicinity of K-8 schools,
- 3. Student sessions on bicycle and pedestrian safety, health, and environment, and
- 4. Funding for training, volunteers, and managers of safe routes to school programs. (section 1404(f)(2)(a))

Recreational Trails Program Projects

Eligible Recreational Trails Program projects include:

- 1. Maintenance and restoration of existing recreational trails;
- 2. Development and rehabilitation of trailside and trailhead facilities and trail linkages;
- 3. Purchase and lease of recreational trail construction and maintenance equipment;
- 4. Construction of new recreational trails (with some restrictions for new trails on Federal lands);
- Acquisition of easements and fee simple title to property for recreational trails or recreational trail corridors;
- 6. Assessment of trail conditions for accessibility and maintenance;
- 7. Development and dissemination of publications and operation of educational programs to promote safety and environmental protection, (as those objectives relate to one or more of

- the use of recreational trails, supporting non-law enforcement trail safety and trail use monitoring patrol programs, and providing trail-related training), but in an amount not to exceed 5 percent of the apportionment made to the State for the fiscal year; and
- 8. Payment of costs to the State incurred in administering the program, but in an amount not to exceed 7 percent of the apportionment made to the State for the fiscal year.

Eligible Applicants and Project Sponsors

MAP-21 authorizes the following entities to apply for Transportation Alternatives Program funding:

- Local governments.
- Regional Transportation Authorities.
- Transit Agencies.
- Natural Resource or public lands agencies.
- School Districts, local education agencies or schools.
- Tribal governments.
- Any other local or regional governmental entity with responsibility for oversight of transportation or recreational trails (other than a metropolitan planning organization or a State agency that the State determines to be eligible).
- A non-eligible project sponsor (such as a non-profit) may partner with an eligible cosponsor in applying for funds.

Eligible Costs

Only certain costs are eligible for reimbursement through the Transportation Alternatives Program. An obligation of funds occurs when a project is approved and a project agreement is executed between the Federal government (FHWA division office) and the Iowa DOT. This is called FHWA Authorization. This does not generally occur until a project has cleared a number of steps in the project development process including the execution of a project agreement between the project sponsor and the Iowa DOT. Although considerable time and money may have already been spent developing a project, the obligation of funds upon FHWA Authorization marks the beginning of

project costs which are eligible for reimbursement. Any design and feasibility studies conducted prior to receipt of a Notice to Proceed from the Iowa DOT are not eligible for reimbursement.

After obligation and FHWA Authorization, many project specific costs are eligible. Preliminary and final engineering work including project development, acquisition of right-of-way, environmental work, cost estimates, construction plans, and architectural work are eligible after approval is granted by the Iowa DOT. Utility relocations as permitted under Iowa Code, construction engineering, and construction costs would also be eligible. Any administrative, maintenance, or general planning studies would not be eligible. Upon award, each project will be assigned a dedicated contact person within the Iowa DOT who will work with the project sponsor through each step of the project development process.

Local Match

Transportation Alternatives Program funds may pay for up to 80 percent of eligible project costs or up to the approved grant maximum, whichever is less. A local match is required to pay for 20 percent or more of the remaining project costs. This match requirement also applies to traditional Safe Routes to School projects. Federal funds cannot be used as matching funds, unless expressly permitted by law. State funds are eligible for use as match. In-kind services or donated services, materials, or real property donated by a third party may also be counted as match under certain circumstances and with Iowa DOT approval.

Application Process

Deadline

Application submittals for each funding round must be postmarked by **the deadline date**, and include an original and four (4) hardcopies of the completed application and all attachments. Email submissions of the completed application by the stated deadline are allowed, but the original and four (4) hardcopies of the completed application must follow by mail.

Required Submittal

A complete application will consist of the following:

- 1. A completed application form.
- 2. A narrative assessing existing conditions, outlining the concept of the proposed project, and providing adequate project justification as described in the application form.
- 3. A detailed map identifying the location of the project.
- 4. If applicable, a sketch-plan of the project, including cross-section for bicycle or pedestrian facilities.
- 5. An itemized breakdown of the total project costs.
- 6. A time schedule for the total project development.
- 7. An official endorsement of the project from the authority to be responsible for its maintenance and operation according to the requirements included in the application form.
- 8. If applicable, a letter of support for the project from the scenic or historic byway board.
- 9. A narrative discussing the public input process that was followed, the extent to which adjacent property owners and others have been informed of the proposed project, and an assessment of their acceptance.

Project Selection

In addition to meeting Transportation Alternatives Program eligibility requirements, projects funded under the Statewide Transportation Alternatives Program are intended to have a statewide or multi-regional significance. As such, applications for projects such as trails that could be considered primarily local impact projects will not be scored favorably.

An assessment of the relative statewide significance of a project may be made by considering the following:

- 1. Statewide or multi-regional impact of the project,
- 2. Degree of enhancement of the quality or utility of the state's overall surface transportation system,
- 3. State or multi-regional tourism benefits, and
- 4. Degree of statewide or multi-regional planning implemented

Federal Requirements, Standards, or Guidelines

Since the Statewide Transportation Alternatives Program is a part of the Federal-aid highway program, awarded projects are subject to certain Federal laws and regulations including:

- 1. Involvement of the public, including the adjacent property owners, in the development of the project.
- 2. Compliance with the Uniform Relocation Property Assistance and Real Property Acquisition Policies Act (the Uniform Act) for the acquisition of easements or the purchase of land in fee simple. This includes fair treatment practices and may include the completion of an appraisal on parcels to be acquired. This requirement applies whether or not federal funds will be used for the acquisition costs.
- 3. National Environmental Policy Act (NEPA). This requires verification the project is not harmful to the environment in the following areas:
 - 1. Noise impacts of noise during and after construction.
 - 2. Air Quality compliance with Iowa's state implementation plan for maintaining its attainment status relative to the national ambient air quality standards. Conformity with the requirements of the Clean Air Act must be verified.
 - Cultural Resources disturbances to areas of archaeological or historical significance.
 Properties proposed for rehabilitation or preservation must be eligible for or on the list of the National Register of Historic Places. (Section 106 of the National Historic Preservation Act)
 - 4. Water Quality impacts to water quality.
 - 5. Wetlands impacts to wetlands.
 - 6. Floodplains impacts to regulatory floodways or to a 110-year floodplain.
 - 7. Farmland Protection impacts to surrounding farmland.
 - 8. Hazardous Waste Sites location of and impacts to hazardous waste sites.
- 4. Americans with Disabilities Act (ADA). Projects must conform to the Americans with Disabilities Act, which allows for reasonable access to the project for persons with disabilities.

- 5. Disadvantaged Business Enterprises (DBE) and Minority Business Enterprises (MBE). Verification must be received that efforts have been made to solicit bids from disadvantaged and minority business enterprises.
- 6. Davis-Bacon Wage Requirements. Projects will be required to comply with Davis-Bacon wage requirements, which state that contractors will conform to federal minimum wage requirements.
- 7. Competitive bidding requirements. Construction projects are required to be let through the Iowa DOT or according to procedures for a public letting as per Sections 26.3 through 26.13 of the Code of Iowa.
- 8. Permits or Other Approvals. It is the project owner/sponsor's responsibility to obtain all permits or other approvals that may be required as a result of the activities proposed as part of the project.

Appendix C

<u>DMATS Resolutions Supporting Iowa, Illinois and Wisconsin DOTs Safety,</u>

<u>Pavement and Bridge and System and Freight Reliability targets</u>

&

DMATS Resolution adopting Performance Measures and Targets developed by Jule Transit for State of Good Repair.

DMATS RESOLUTION 2020-09-1

A RESOLUTION ADOPTING THE IOWA DEPARTMENT OF TRANSPORTATION HIGHWAY SAFETY IMPROVEMENT PROGRAM PERFORMANCE MEASURE TARGETS

whereas the U.S. Department of Transportation established five performance measures for the Highway Safety Improvement Program (HSIP) within the National Performance Management Measures: Highway Safety Improvement Program; Final (23 CFR 490, Subpart B); and

WHEREAS on August 31, 2020 the Iowa Department of Transportation (IADOT) established 5-year rolling average statewide targets from calendar year 2017 to calendar year 2021 for each of the five HSIP performance measures in accordance with 23 CFR 490.207; and

WHEREAS metropolitan planning organizations (MPOs) must annually establish targets within 180 days after the State DOT for each of the five HSIP performance measures by either agreeing to plan and program projects so that they contribute to the accomplishment of IADOT's HSIP target(s) or commit to quantifiable HSIP target(s) for the metropolitan planning area; and

NOW, THEREFORE, BE IT RESOLVED

that the DMATS agrees to plan and program projects so that they contribute toward the accomplishment of the IADOT's calendar year 2017 to calendar year 2021 HSIP target(s) for performance measures listed in the table below. The table shows the historical and predicted five-year rolling averages for the five targets. The highlighted numbers represent Iowa's 2017-2021 safety targets.

	Five-year Rolling Averages			
Performance Measure	2015-2019 Baseline	2017-2021 Target		
Number of Fatalities	342.0	336.8		
Fatality Rate*	1.019	0.983		
Number of Serious Injuries	1,420.0	1,370.8		
Serious Injury Rate*	4.230	4.002		
Non-Motorized Fatalities and Serious Injuries	132.6	131.0		

^{*}Rates are per 100 million vehicle miles traveled (VMT)

Approved this 10th day of September 2020.

Attest:

Roy D. Buol, DMATS

Loy D. Burl

Chairperson

Kelley H. Deutsneyer

Kelley Deutmeyer, ECIA

Executive Director

DMATS RESOLUTION 2020-09-4

A RESOLUTION ADOPTING THE ILLINOS DEPARTMENT OF TRANSPORTATION HIGHWAY SAFETY IMPROVEMENT PROGRAM PERFORMANCE MEASURE TARGETS

whereas the U.S. Department of Transportation established five performance measures for the Highway Safety Improvement Program (HSIP) within the National Performance Management Measures: Highway Safety Improvement Program; Final (23 CFR 490, Subpart B); and

WHEREAS the Illinois Department of Transportation (ILDOT) established 5-year rolling average statewide targets for calendar year 2021 for each of the five HSIP performance measures in accordance with 23 CFR 490.209; and

WHEREAS metropolitan planning organizations (MPOs) must annually establish targets within 180 days after the State DOT for each of the five HSIP performance measures by either agreeing to plan and program projects so that they contribute to the accomplishment of ILDOT's HSIP target(s) or commit to quantifiable HSIP target(s) for the metropolitan planning area; and

NOW, THEREFORE, BE IT RESOLVED

that the DMATS agrees to plan and program projects so that they contribute toward the accomplishment of the ILDOT's calendar year 2021 HSIP target(s) for the following performance measures:

Performance Measures		2% Reduction Annually as Compared to 2015-2019 Baseline			
	2020	2021			
Number of Fatalities	1,020.4	1,000.0			
Fatality Rate*	0.95	0.93			
Number of Serious Injuries	11,792.2	11,556.4			
Serious Injury Rate*	11.01	10.79			
Non-Motorized Fatalities and Serious Injuries	1,548.6	1,517.6			

^{*}Rates are per 100 million vehicle miles traveled (VMT)

Approved this 10th day of September 2020.

Attest:

Roy D. Buol, DMATS Chairperson

Loy D. Burl

Kelley Deutmeyer, ECIA Executive Director

Kelley H. Dentmeyen

DMATS RESOLUTION 2020-09-03

A RESOLUTION ADOPTING THE WISCONSIN DEPARTMENT OF TRANSPORTATION HIGHWAY SAFETY IMPROVEMENT PROGRAM PERFORMANCE MEASURE TARGETS

whereas the U.S. Department of Transportation established five performance measures for the Highway Safety Improvement Program (HSIP) within the National Performance Management Measures: Highway Safety Improvement Program; Final (23 CFR 490, Subpart B); and

WHEREAS the Wisconsin Department of Transportation (WisDOT) established statewide calendar year 2021 targets for each of the five HSIP performance measures in accordance with 23 CFR 490.209(c): and

WHEREAS metropolitan planning organizations (MPOs) must annually establish calendar year targets for each of the five HSIP performance measures by either agreeing to plan and program projects so that they contribute to the accomplishment of WisDOT's HSIP target(s) or commit to quantifiable HSIP target(s) for the metropolitan planning area; and

NOW, THEREFORE, BE IT RESOLVED that the DMATS agrees to plan and program projects so that they contribute toward the accomplishment of the WisDOT's calendar year 2021 HSIP target(s) for the following performance measures:

Measure	2015 - 2019 Baseline Averages ¹	2021 Safety Targets ¹
Number of Fatalities	587.8	576.0
Number of Serious Injuries	3050.4	2897.9
Rate of Fatalities per 100 million VMT	0.908	0.890
Rate of Serious Injury per 100 million VMT	4.718	4.482
Number of Non-Motorized Fatalities and Serious Injuries	368.6	350.2

¹Final 2019 FARS data was not available at the time of HSIP target submittal. The historical difference between state fatality data and FARS data was used to adjust 2019 state fatalities data in calculating the fatalities baselines and targets.

Attest:	
Loy D. Burl	Kelleg H. Dentmeyen
Roy D. Ruol. DMATS	Kelley Deutmeyer ECIA

Executive Director

Approved this 10th day of September 2020.

Chairperson

DMATS RESOLUTION 2020-11-1

A RESOLUTION ADOPTING THE IOWA DEPARTMENT OF TRANSPORTATION TARGETS FOR PERFORMANCE MEASURES RELATED TO SYSTEM PERFORMANCE ON THE NHS.

WHEREAS

the U.S. Department of Transportation under 23 CFR Part 450 and 49 CFR Part 613 (Metropolitan Transportation Planning) require that an Metropolitan Planning Organization establish performance targets that address the performance measures or standards established under 23 CFR Part 490 (National Performance Management Measures), 49 U.S.C. 5326(c), and 49 U.S.C. 5329(d) to use in tracking progress toward attainment of critical outcomes for the region of the metropolitan planning organization; and

WHEREAS

said federal regulations require that the selection of targets that address performance measures described in 23 U.S.C. 150(c) shall be in accordance with the appropriate target setting framework established in 23 CFR Part 490, and shall be coordinated with the relevant State(s) to ensure consistency, to the maximum extent practicable; and

WHEREAS

said federal regulations require that a Metropolitan Planning Organization establish performance targets no later than 180 days after the date on which the relevant State or provider of public transportation establishes performance targets; and

WHEREAS

the Iowa Department of Transportation (IADOT) established adjusted statewide performance targets for the National Highway System (NHS) in accordance with 23 CFR 490.209; for the following category with effective date:

System Reliability Performance Measures on the NHS (established on September, 30, 2020); and

WHEREAS

metropolitan planning organizations (MPOs) must establish performance measure targets by either agreeing to plan and program projects so that they contribute to the accomplishment of IADOT's adjusted statewide performance targets for the NHS or commit to quantifiable target(s) for the metropolitan planning area; and

NOW, THEREFORE, BE IT RESOLVED that the DMATS agrees to plan and program projects so that they contribute toward the accomplishment of the IADOT's adjusted statewide targets for each of the performance categories as shown in Attachment 1.

Approved this 12th day of November 2020.

Attest:

Roy D. Buol, DMATS

Chairperson

Kelley H. Deutsneyer

Kelley Deutmeyer, ECIA

Executive Director

ATTACHMENT 1

Performance measure	2017 Baseline	2-year target	2-year performance	Original 4-year target	Adjusted 4-year target
Person-miles traveled on the Interstate that are reliable	100.0%	99.5%	99.3%	99.5%	98.5%
Truck Travel Time Reliability (TTTR) Index	1.12	1.14	1.19	1.14	1.21

DMATS RESOLUTION 2020-11-2

A RESOLUTION ADOPTING THE ILLINIOS DEPARTMENT OF TRANSPORTATION TARGETS FOR PERFORMANCE MEASURES RELATED TO BRIDGE AND PAVEMENT CONDITIONS ON THE NATIONAL HIGHWAY SYSTEM (NHS), AND SYSTEM AND FREIGHT PERFORMANCE ON THE NHS.

WHEREAS

the U.S. Department of Transportation under 23 CFR Part 450 and 49 CFR Part 613 (Metropolitan Transportation Planning) require that an Metropolitan Planning Organization establish performance targets that address the performance measures or standards established under 23 CFR Part 490 (National Performance Management Measures), 49 U.S.C. 5326(c), and 49 U.S.C. 5329(d) to use in tracking progress toward attainment of critical outcomes for the region of the metropolitan planning organization; and

WHEREAS

said federal regulations require that the selection of targets that address performance measures described in 23 U.S.C. 150(c) shall be in accordance with the appropriate target setting framework established in 23 CFR Part 490, and shall be coordinated with the relevant State(s) to ensure consistency, to the maximum extent practicable; and

WHEREAS

said federal regulations require that a Metropolitan Planning Organization establish performance targets no later than 180 days after the date on which the relevant State or provider of public transportation establishes performance targets; and

WHEREAS

the Illinois Department of Transportation (ILDOT) established adjusted statewide performance targets for the National Highway System (NHS) in accordance with 23 CFR 490.209; for the following categories:

- 1. Pavement Performance Measures on the NHS
 - 2. Bridge Performance Measures on the NHS
 - 3. Travel and Freight Reliability Performance Measures on the NHS; and

WHEREAS

metropolitan planning organizations (MPOs) must annually establish performance measure targets by either agreeing to plan and program projects so that they contribute to the accomplishment of ILDOT's adjusted statewide performance targets for the NHS or commit to quantifiable target(s) for the metropolitan planning area; and

NOW, THEREFORE, BE IT RESOLVED that the DMATS agrees to plan and program projects so that they contribute toward the accomplishment of the ILDOT's adjusted NHS target(s) for each of the performance categories as shown in Attachment 1.:

Approved this 12th day of November 2020.

Attest:

Roy D. Buol, DMATS

Chairperson

Kelley H. Deutsneyew Kelley Deutmeyer, ECIA Executive Director

ATTACHMENT 1

Illinois Summary of Performance Measures and Targets					
Performance Measure	Baseline	2-Year Condition/ Performance	2-Year Targets	4-Year Target	4-Year Target Adjustment
Percentage of Pavements of the Interstate System in Good Condition		61.1%		65.0%	61.0%
Percentage of Pavements of the Interstate System in Poor Condition		0.7%		4.9%	2.0%
Percentage of Pavements of the Non-Interstate NHS in Good Condition	37.6%	39.1%			
Percentage of Pavements of the Non-Interstate NHS in Good Condition (Full Distress + IRI)		24.3%	27.0%	27.0%	21.0%
Percentage of Pavements of the Non-Interstate NHS in Poor Condition	19.4%	19.4%			
Percentage of Pavements of the Non-Interstate NHS in Poor Condition (Full Distress + IRI)		8.6%	6.0%	6.0%	9.0%
Percentage of NHS Bridges Classified as in Good Condition	29.1%	26.2%	28.0%	27.0%	23.5%
Percentage of NHS Bridges Classified as in Poor Condition	11.6%	13.3%	13.0%	14.0%	15.5%
Percent of the Person-Miles Traveled on the Interstate That Are Reliable	80.8%	79.3%	79.0%	77.0%	
Percent of the Person-Miles Traveled on the Non-Interstate NHS That Are Reliable		89.6%		83.3%	
Truck Travel Time Reliability (TTTR) Index	1.30	1.33	1.34	1.37	

DMATS RESOLUTION 2018-10-1

A RESOLUTION ADOPTING THE WISCONSIN DEPARTMENT OF TRANSPORTATION TARGETS FOR PERFORMANCE MEASURES RELATED TO BRIDGE AND PAVEMENT CONDITIONS ON THE NATIONAL HIGHWAY SYSTEM (NHS), AND SYSTEM AND FREIGHT PERFORMANCE ON THE NHS.

WHEREAS

the U.S. Department of Transportation under 23 CFR Part 450 and 49 CFR Part 613 (Metropolitan Transportation Planning) require that an Metropolitan Planning Organization establish performance targets that address the performance measures or standards established under 23 CFR Part 490 (National Performance Management Measures), 49 U.S.C. 5326(c), and 49 U.S.C. 5329(d) to use in tracking progress toward attainment of critical outcomes for the region of the metropolitan planning organization; and

WHEREAS

said federal regulations require that the selection of targets that address performance measures described in 23 U.S.C. 150(c) shall be in accordance with the appropriate target setting framework established in 23 CFR Part 490, and shall be coordinated with the relevant State(s) to ensure consistency, to the maximum extent practicable; and

WHEREAS

said federal regulations require that a Metropolitan Planning Organization establish performance targets no later than 180 days after the date on which the relevant State or provider of public transportation establishes performance targets; and

WHEREAS

the Wisconsin Department of Transportation (WisDOT) established statewide performance targets for the National Highway System (NHS) in accordance with 23 CFR 490.209; for the following categories with effective dates:

- 4. Pavement Performance Measures on the NHS (established on May 18, 2018)
- 5. Bridge Performance Measures on the NHS (established on May 18, 2018)
- 6. Travel and Freight Reliability Performance Measures on the NHS (established on May 18, 2018); and

WHEREAS

metropolitan planning organizations (MPOs) must annually establish performance measure targets by either agreeing to plan and program projects so that they contribute to the accomplishment of WisDOT's established statewide performance targets for the NHS or commit to quantifiable target(s) for the metropolitan planning area; and

NOW, THEREFORE, BE IT RESOLVED that the DMATS agrees to plan and program projects so that they contribute toward the accomplishment of the WisDOT's NHS target(s) for each of the performance categories as shown in Attachment 1.:

Approved this 18th day of October 2018.

Attest:

Roy D. Buol, DMATS

Chairperson

Kelley H. Dentmeyer ECIA

Kelley Deutmeyer, ECIA Executive Director

ATTACHMENT 1

Wisconsin Department of Transportation NHS Pavement Condition Targets

Measure	2-Year Target (2019)	4-Year Target (2021)
Interstate – Percentage pavements in "Good" condition	NA	≥ 45%
Interstate – Percentage pavements in "Poor" condition	NA	≤ 5%
Non-Interstate NHS – Percentage pavements in "Good" condition	≥ 20%	≥ 20%
Non-Interstate NHS – Percentage pavements in "Poor" condition	≤12%	<u>≤</u> 12%

Wisconsin Department of Transportation NHS Bridge Condition Targets

Measure	2-Year Target (2019)	4-Year Target (2021)
Percentage of NHS bridges by deck area in "Good" condition	≥ 50%	≥ 50%
Percentage of NHS bridges by deck area in "poor" condition	≤ 3%	≤ 3%

Wisconsin Department of Transportation NHS Freight Performance Targets

Measure	2017 Results	2-Year Target (2019)	4-Year Target (2021)
Travel Reliability			
4) Percentage of person-miles traveled that are reliable on the Interstate	97.9%	94.0%	90.0%
5) Percentage of person-miles traveled that are reliable on the Non-Interstate NHS	93.9%	NA	86.0%
Freight Reliability			
6) Truck Travel Time Reliability Index on the Interstate	1.16	1.40	1.60

RESOLUTION NO. 2021-03-1

RESOLUTION AUTHORIZING DUBUQUE METROPOLITIAN AREA TRANSPORTATION STUDY (DMATS) ADOPTING JULE TRANSIT ASSET MANAGEMENT PEROFRMANCE MEASURES.

WHEREAS, FTA published the Public Transportation Agency Safety Plan (PTASP) Final Rule on July 19, 2018. PTASP requires certain operators of public transportation systems that receive federal funds under FTA's Urbanized Area Formula Grants to develop safety plans that include the processes and procedures to implement Safety Management Systems (SMS); and,

WHEREAS, As JULE transit is a recipient and sub-recipient of federal financial assistance under the Urbanized Area Formula Program (49 U.S.C. § 5307) that operates public transportation, JULE will be required to set transit safety performance targets; and,

WHEREAS, the PTASP Rule requires transit providers to set safety performance targets by December 31, 2020; and,

WHEREAS, the Planning Rule requires each MPO to establish initial transit safety performance targets no later than June 30, 2021 or 180 days after the date on which the relevant State or public transportation provider establishes its safety performance targets; and,

WHEREAS, the JULE transit adopted safety performance targets on October 19, 2020; and,

NOW THEREFORE, BE IT RESOLVED BY DMATS POLICY BOARD THAT:

Section 1. DMATS adopts the safety performance measures and targets developed by JULE as identified below:

Safety Performance Targets

Specify performance targets based on the safety performance measures established under the National Public Transportation Safety Plan.

Mode of Transit Service	Fatalities (Total)	Fatalities (Rate)	Injuries (Total)	Injuries (Rate)	Safety Events (Total)	Safety Events (Rate)	System Reliability
fixed	0	0	0	0	8	1.72	58.139
mini	0	0	0	0	13	5.01	20.000

Source: Jule Transit

Attest:	
Loy D. Sunt	Kelleze H. Dentmeyen
Roy D. Buol, DMATS Chairperson	Kelley Deutmeyer, ECIA Executive Director

Approved this 11th day of March 2021.